



Dover District

Authority Monitoring Report 2016/2017

December 2017

Contents

1	Ove	rview	4
	1.1	Key Findings from the AMR 2016/17	4
	1.2	Direction of Travel	9
2	Intro	duction	13
3	The	District and its People	16
	3.1	Geography	16
	3.2	Population	19
	3.3	Health and Social Wellbeing	22
4	Plan	ning for the Future	29
	4.1	Current Planning Policies	29
	4.2	Local Plan Review	29
	4.3	Planning Documents Under Preparation	33
	4.4	Duty to Co-operate	42
5	Mon	itoring of Current Policies	52
	5.1	Effectiveness of Development Management Policies	52
	5.2	Number of Decisions Allowed on Appeal	55
	5.3	Changes to Permitted Development Rights	57
6	Reta	il, Services and Facilities	61
	6.1	Health of the District's Centres	61
	6.2	Changes in Retail Floorspace	64
	6.3	Changes in Community Floorspace	66
	6.4	Changes in Leisure Floorspace	66
7	Hou	sing	69
	7.1	Delivery of New Homes	69
	7.2	Five Year Housing Land Supply	74
	7	.2.1 Background	74
	7	.2.2 The Calculation	76
	7	.2.3 Key Components of the 5 Year Housing Land Supply	77
	7.3	Housing Trajectory	82

Contents

	7.4	Affordable Housing	83	
	7.5	Gypsy and Traveller Pitch Provision	85	
8	The E	Economy	87	
	8.1	Changes in Employment Floorspace	87	
	8.2	Jobs	91	
9	Envir	onment and Sustainability	97	
	9.1	Environment	97	
	9.2	Sustainability	99	
	9.3	Historic Environment	100	
10	Infra	structure	104	
	10.1	Infrastructure Delivery	104	
	10.2	Development Contributions	105	
11	Strat	egic Sites	109	
	11.1	The Port of Dover and Dover Waterfront	109	
	11.2	Mid Town Dover	111	
	11.3	Former Connaught Barracks Complex	112	
	11.4	Whitfield Urban Expansion	113	
	11.5	St James's, Dover	114	
	11.6	Discovery Park Enterprize Zone	115	
12	Over	all Conclusion	119	
Α	pper	ndices		
1	Moni	toring Indicators	121	
		ement Hierarchy		
		ery of Housing Allocations		
		nt Planning Permissions		
	Infrastructure Delivery Table			

Overview

1 Overview

- 1.1 This is the thirteenth Authority Monitoring Report (AMR) produced by Dover District Council (DDC), reporting on progress in implementing the Council's Development Plan between 1st April 2016 and 31st March 2017.
- 1.2 The Development Plan for the District comprises:
- The Dover District Core Strategy (2010);
- The Land Allocations Local Plan (2015);
- Worth Neighbourhood Plan (2015);
- KCC Minerals and Waste Local Plan 2013 2030 (2016);
- Saved Local Plan Policies (2002); and
- Policies Map.
- 1.3 The AMR serves a number of purposes, the main ones being:
- to assess the effectiveness of the Council's current planning policies set out in the Development Plan;
- to monitor the delivery of the Council's Development Plan and assess whether the Council is meeting the social, economic and environmental objectives set out in the Plan;
- to act as a record of the amount of development which has taken place in the District during the year; and
- to set out the Council's progress against its 'Local Development Scheme', a high level project plan for the production of new planning documents and policies.
- 1.4 The AMR will also be used to monitor progress regarding the preparation of the Council's new District Local Plan, following a decision by Cabinet in March 2017 to review the Core Strategy (2010) and Land Allocations Local Plan (2015) and produce a new NPPF compliant Local Plan.

1.1 Key Findings from the AMR 2016/17

1.5 Prior to the adoption of the new District Local Plan, the AMR will continue to monitor the implementation of the Dover District Core Strategy (2010) and the Land Allocations Local Plan (2015). The Core Strategy (2010) details a number of objectives covering social issues, the economy, the environment, as well as housing and infrastructure delivery. The key findings from the AMR for each of these indicators are summarised as follows:

Social

1.6 The total population of the District now stands at 113,100 people (ONS 2014 SNPP), exceeding the Core Strategy target for 2026 of 111,500 people. The working age population of the District is still someway under the Core Strategy target of 72,100 and is currently at 67,700 (ONS 2014 SNPP). By 2037, the population of the District

is forecast to increase to 127,200, predominantly due to domestic migration. The age profile of the population is also set to increase; demonstrating a need to plan for an ageing population across the district.

- 1.7 The Dover District is in England's most deprived half of local authorities with 4 Lower-Layer Super Output Areas (LSOAs) falling within the most deprived 10% of LSOAs nationally and 1 LSOA in the top 5% most deprived areas in the country. The District's position in the national ranking has worsened over the Plan period (2006-2026) and is now considered to be more deprived than in 2007. This signifies that the Council is behind its Core Strategy target of improving social disadvantage in the most deprived wards and clearly demonstrates a need to work better with a range of delivery partners in order to help address this important issue.
- 1.8 The health profile of people in the Dover District is varied compared with the England average. Life expectancy for both men and women is slightly lower than the England average. In the most deprived areas of Dover, life expectancy is 7.7 years and 2.7 years lower for men and women respectively, compared to those in the least deprived areas. This situation has worsened since the start of the Plan period (2006).

The Economy

- 1.9 The District represents a reasonably small but productive economy in East Kent. Employment floorspace within the district is dominated by industrial uses (B2 and B8 uses) and the Dover District has the second largest stock of industrial space and the second smallest stock of offices in East Kent.
- 1.10 Over the monitoring period (2016/17) a total of 4,650 sqm of employment floorspace (B1, B2 and B8 uses) was permitted in the District (this is a net overall figure taking into account gains and losses). Of this, the main gains in employment floorspace were seen in B1c and B2 uses and can be largely attributed to 2 applications at Discovery Park Sandwich. The main losses in employment floorspace were seen in B1a office space, with losses from Protea House, Market Square and Castle Street in Dover. This echoes longer term trends in employment floorspace in the District, which has principally seen gains in industrial uses (B1c and B2) and losses in B1a office space.
- 1.11 Discovery Park continues to attract high levels of investment and is now one of the UK's top performing Enterprise Zones and is home to over 150 companies and 3,346 employees from established organisations to emerging start-ups in the fields of life science, pharmaceuticals, biotechnology, science and technology. However, while the high level of investment at Discovery Park is extremely positive for the District, the low level of investment across other employment areas is a concern and illustrates that more needs to be done to promote other sites such as the White Cliffs Business Park.
- 1.12 The Dover District has recorded a loss of 4,700 jobs during the first 10 years of the Core Strategy Plan period from 2006 to 2016 across most sectors, with only education, hospitality and recreation, finance and insurance, and information and

communication showing an increase in employment. The Core Strategy objective was to deliver 6,500 jobs over the Plan period, the opposite has occurred and the economy has contracted, with future growth forecast at 2,700 jobs over the period to 2037.

- 1.13 Furthermore, the latest job density figures published by NOMIS in 2015 show that the number of jobs in the District has declined from 41,000 in 2014 to 40,000 jobs in 2015 which equates to a jobs density of 0.59, significantly below the Kent average. Looking at these figures more closely the Business Register & Employment Survey (BRES) shows that the District has lost 700 employee jobs (net figure) over the monitoring year although there are gains and losses across a number of sectors. The sector with the largest loss over the monitoring period is 'human health and social work activities' with 800 losses but it should be noted that in fact the same sector shows an 800 increase in the previous period 2014/15. KCC who published this bulletin have highlighted this figure as being potentially unreliable and if the number of employee jobs in the District is considered without this sector being included there is no overall change in the monitoring year.
- **1.14** Positively, skill attainment levels in the District have improved over the Plan period. The percentage of residents of working age without qualifications has decreased and is now lower than the Kent average. The percentage of working age residents with NVQ 4 qualification or higher has increased and the gap between the District and the Kent average is decreasing, which is very positive news.
- 1.15 With regard to development in the retail and leisure sector in the District, work is continuing on the St James' development site (also known as the Dover Town Investment Zone (DTIZ)) in the Dover Town Centre, which is an extremely positive step for the regeneration of Dover and for the District holistically, as the development will bring new shops, cafés, restaurants and a cinema into the heart of the Dover Town Centre. Work has also commenced on the Area Action Plan (AAP) for Dover Waterfront area and a Public Realm Strategy for the Town Centre. This work will build on the momentum created through the St James' development and seek to deliver new retail, leisure, housing and employment to re-invigorate Dover's sea front. In addition to this, the development of a new Lidl foodstore (use class A1) at Whitfield was granted permission over the monitoring period and is currently under construction.
- 1.16 Across the remainder of the District there has only been a limited amount of activity in the retail and leisure sector. Since the last monitoring period there has been a decrease in retail floorspace built from 298 sq m during 2015/16 to -715 in 2016/17. There has also been a decrease in leisure floorpsace with 259 sq m and 108 sq m built in 2015/16 and 2016/17 respectively. Recent shopping surveys of shopping frontages in the District show that Dover has a vacancy rate of 15.28%, Deal 2.83% and Sandwich 7.0%. Over the monitoring year, the vacancy rate in Dover has increased from 14% (2015/16) to 15.28% (2016/17), this rate is above the national average of 11.1%. Clearly the rise in vacancy rates in Dover is of key concern and needs to be very closely monitored in relation to the opening of the St James' development and how the Local Plan can be used to support the existing town centre.

- 1.17 In Deal the vacancy rate has increased slightly over the monitoring year from 2% to 2.83% although this centre still has the lowest overall percentage. Sandwich has seen some losses in the secondary shopping frontages although this has been offset by some gains and therefore the overall vacancy rate remains unchanged from last monitoring period at 7%.
- 1.18 In 2015/16, the number of passengers entering and exiting Dover Priory fell from 961,174 to 883,394 (Office of Rail and Road, Estimates of Station Usage). This may be explained by the fact that the line between Dover Priory and Folkestone West was closed for a number of months in 2016 whilst emergency repair works were carried out on the sea wall adjacent to the railway line. The decline in passenger numbers in 2015/16 is concerning and will need to be monitored, especially as passenger volumes at Dover Priory are still relatively modest compared to other stops on the High Speed line. Efforts need to be made to capitalise more on the High Speed line in the District through the construction of additional car parking facility, adjacent to the railway station.

Environment

- 1.19 Measures have been taken over the monitoring year to improve the environment in the District. The Council completed the St Radigunds play area project during the monitoring period at Triangles Community Centre in Coombe Valley, Dover. In addition, other play area providers have also been actively increasing capacity of their facilities such as Wingham Parish Council replaced a local play area to provide a Multi-Use Games Area, opened in March 2017.
- 1.20 The Council's adopted Parks and Amenity Open Spaces Strategy placed a very high priority on raising standards and capacity at the District's most popular park, Kearsney Abbey. The project to restore Kearsney Abbey and Russell Gardens secured a £3million grant in July 2016, the project will run until June 2020.
- **1.21** The District has a rich and varied historical landscape and over the monitoring period there has been one new heritage designation in the District, namely a pair of acoustic mirrors in the Fan Bay as a scheduled monument. Furthermore, the Heritage Strategy identified the need for a programme of Conservation Area appraisals in order to facilitate understanding of the special interest of the Conservation Areas, and to enable management and monitoring of the areas through the development of guidance and advice, and the widening of Article 4(2) Directives. In the monitoring period the Heritage team have progressed with:
- Nelson Street Deal Conservation Area Appraisal the Appraisal drafted by the Deal Society was adopted in January 2017 and work has progressed on implementing an Article 4 Direction on the newly defined conservation area to manage changes; and
- Waterloo Crescent Conservation Area Appraisal the draft appraisal was prepared by the Regeneration Delivery Section in the early autumn of 2016 and consultation is to be held during the next monitoring period.

- **1.22** A review of the District's historic parks and gardens is also underway and reports are expected to be available from spring 2018.
- **1.23** Additionally, KCC is continuing to develop an Urban Archaeological Database for Dover to help planners and developers prepare and assess development proposals to help conserve Dover's remarkable heritage. The first phase of this work is expected to be completed by autumn 2017.

Housing and Infrastructure Delivery

- 1.24 Whilst the Council experienced the highest housing completion figure since 1989 of 726 dwellings during the last monitoring period, a total 406 net completions were recorded during 2016/17. Currently, there are 4,196 units which have planning permission, however are not started and 387 units which are under construction in the District, which should help to maintain the rate of housing completions in the District over the coming years. Using the Objectively Assessed Need for housing, identified in the Council's Strategic Housing Market Assessment (SHMA, 2017) the Council is able to demonstrate that the District has a 5 year Housing Land Supply of 5.65 years.
- 1.25 Although there has been a decline in housing completions this monitoring period, there are very encouraging signs that a range of allocated housing sites across the District are continuing to come forward for development, as 63% of total completions have come from housing allocations. The Development Plan allocates sites to deliver approximately 10,273 homes across the district.
- 1.26 To date, 4,211 homes have been granted planning permission on allocated sites (221 within this monitoring period) and 1,023 of these homes are now completed (248 within the monitoring period). Total housing allocations granted planning permission is lower than that granted in 2015/16. Whilst it is encouraging that the Council's housing allocations are starting to come forward, completions are still behind schedule and a large amount of development in the District still comes from windfall sites (37%), indicating that it is not Plan-led development. The majority of development over the monitoring period occurred in Deal (179 units), followed by Dover (87 units) and Aylesham (78 units). The Strategic allocation at Whitfield (where the majority of the development is planned for Dover) being significantly behind target having only delivered 91 homes to date (out of 5,750 planned), although work on the construction of a new roundabout on the A256 is now complete.
- 1.27 Of the 1,006 dwellings granted permission during the monitoring year, 775 were houses,196 flats, 28 bungalows and 7 maisonettes. Approximately, 6% of dwellings granted planning permission over the monitoring period had 1 bedroom; 28% had 2 bedrooms; 44% had 3 bedrooms and 22% had 4 bedrooms plus. Comparing these figures with requirements under Policy CP4 on housing mix shows that we are under delivering on 1 and 2 bedrooms units, on target for 3 bedroom units and over the policy target on 4 bedroom units.

- 1.28 Over the monitoring period, 91 affordable houses were granted permission in the District on 5 sites. However, the Council only achieved its target of 30% affordable housing on two sites: The Old Sorting Office, Charlton Green, Dover and land adjacent to allotments, Folkestone Road, Dover. Further to this, during the monitoring period, 78 affordable homes were completed in the District on two sites: Aylesham and Timperly Place Sholden (Deal). This equates to 19.2% of all housing completions. This is lower than that achieved during 2015/16 where 185 affordable homes were delivered equating to 25.48% of total completions.
- 1.29 Whilst progress is being made with the delivery of affordable housing within the Dover District, the SHMA (2017) advised that in order to meet housing need, 167 affordable homes should be delivered in the district per annum. It is clear that the level of affordable housing delivery in the District is below this level (with the exception of 15/16) and indicates the need to review the Council's strategy to affordable housing provision as part of the preparation of the new District Local Plan. Whilst accepting that delivery of 167 affordable homes per year is unlikely to be achieved.
- **1.30** During 2016/17, 23 residential units have been gained through permitted development rights, the largest number since the right was introduced in 2015. This clearly shows that the Government's policy of allowing residential properties in the countryside is having a noticeable impact on the District.
- 1.31 With regard to infrastructure delivery, since the last monitoring period the Council received £744,518 in S106 contributions from developments across the district. Of this figure, DDC received £543,703 to assist in the delivery of: affordable housing, children's play space, community space, the Thanet Coast Mitigation Strategy, a community development officer for Aylesham Garden Village, and school playing pitches. The remainder of the contributions were passed to Kent County Council (KCC) for the delivery of transport projects, libraries, social facilities and education.
- 1.32 Contributions secured through S106 agreements in this monitoring period are £379,875 less than that received during 2015/16. This can be explained in part by the fall in the number of housing completions as S106 payments are often triggered on commencement of development or by a certain number of occupations and as a result there is a correlation between housing activity/completions and S106 collections.
- 1.33 During this monitoring period the Council submitted a planning application for the relocation of a new £26m Dover District Leisure Centre based in Whitfield; meeting recommendations and objectives set out in the Land Allocations Local Plan (2015) and Indoor Sports Facilities Strategy. Work is now well underway on site.

1.2 Direction of Travel

1.34 Table 1.1 below sets out the direction of travel of the key matters raised in the key findings from the last monitoring period (2015/16) to this monitoring period (2016/17).

Table 1.1 Direction of Travel from 2015/16 to 2016/17

Social			
Population	4>		
Ageing population	4>		
Deprivation levels	4>		
Economy			
Net employment floorspace	▼		
Number of jobs	4 >		
Job density	▼		
Skill attainment levels	A		
Retail floorspace built	A		
Leisure floorspace built	▼		
Vacancy rates			
Dover	A		
Deal	A		
Sandwich	4>		
Passenger numbers from Dover Priory Station	▼		
Environment			
Play areas/ open space	A		
Historic Environment	A		
Housing and Infrastructure Delivery			
Housing completions	▼		
5 year Housing Land Supply	▼		
Allocated sites granted permission ▼			
Allocated sites completions ▼			
Housing mix			
1-bed homes	A		

2-bed homes	▼
3-bed homes	4 ▶
4-bed homes	▼
Affordable housing	▼
S106 contributions	▼

Table 1.2

Key

▲ Value Increased

▼ Value Decreased

▼▶ Value Unchanged

Introduction

two Introduction

2 Introduction

What is the Authority Monitoring Report?

- 2.1 This is the thirteenth AMR produced by DDC and covers a period from 1st April 2016 to 31st March 2017 (the monitoring period).
- 2.2 The AMR serves a number of purposes:
- to assess the performance of the Council's current planning policies and to monitor the delivery of the Council's adopted Development Plan;
- to assess changes in the structure and health of the population in the District;
- to record of the amount of development which has taken place in the District during the monitoring period;
- to look at the health of the District's centres and capture changes in retail floorpsace;
- to capture the level of housebuilding that has been taking place in the District and review the distribution of housebuilding and the type of housing that is being delivered:
- to look at changes in the economy and employment floorspace in the District;
- to monitor the impact of development on the environment;
- to capture progress of the delivery of the Council's strategic land allocations;
- to set out projections and expectations for future development in the District, and assess where policies and approaches may need to change; and
- to set out the Council's progress against its 'Local Development Scheme', a high-level project plan for the production of new planning documents and policies.
- 2.3 Copies of previous AMRs are available and can be downloaded via the District C o u n c i l 's w e b s i t e : https://www.dover.gov.uk/Planning/Planning-Policy-and-Regeneration/Plan-Monitoring/Authority-Monitoring-Report.aspx

What are the key components of the Authority Monitoring Report?

- 2.4 The Council has a set of its own contextual indicators and local indicators in the adopted Core Strategy. The Government's Planning Practice Guidance (PPG) details various pieces of information which Local Planning Authorities (LPAs) should report annually, but is otherwise not prescriptive on what an AMR should contain.
- 2.5 The PPG states that local planning authorities must publish information at least annually that shows progress with Local Plan preparation; report any activity relating to the duty to cooperate; and show how the implementation of policies in the Local Plan is progressing. Furthermore, LPAs are encouraged to report as frequently as possible on planning matters to communities. This is important to enable communities and interested parties to be aware of progress.
- **2.6** LPAs can also use the AMR to provide up-to-date information on the implementation of any neighbourhood plans that have been made, and to determine whether there is a need to undertake a partial or full review of the Local Plan.

two Introduction

- 2.7 Regulation 34 of the Town and Country Planning (Local Planning) (England) Regulations 2012 sets out what information the reports must contain, although there is other useful information that can be set out. In particular, the reports can highlight the contributions made by development, including section 106 planning obligations, Community Infrastructure Levy and New Homes Bonus payments, and how these have been used.
- 2.8 The AMR should be made publicly available.

Structure of the Authority Monitoring Report

- 2.9 In light of the above, the structure of the AMR is as follows:
 - **Chapter 3 The District and its People** providing a spatial portrait of the District and an overview of the population and health profile of the area.
 - **Chapter 4 Planning for the Future** summarising the work undertaken to plan for the future of the District, as well as progress against the Local Development Scheme (LDS), neighbourhood planning and meeting the requirements of the duty to co-operate.
 - **Chapter 5 Monitoring of Current Policies** reviewing the effectiveness of development management policies and the implications of the introduction of permitted development rights.
 - **Chapter 6 Retail, Services and Facilities** looking at the health of the District centres, including the amount of new retail, service and facility floorspace built during the monitoring year.
 - **Chapter 7 Housing** detailing the Council's progress regarding housing delivery, looking at affordable housing provision, Gypsy and Traveller accommodation and future housing land supply.
 - **Chatper 8 The Economy** identifying changes in employment floorspace, jobs, unemployment levels and skills in the District over the monitoring period.
 - **Chapter 9 Environment and Sustainability** assessing the District's environment and the sustainability of new development; across a range of top including the historic environment, open space, energy and transport.
 - **Chapter 10 Infrastructure** reviewing the Council's performance regarding the delivery of infrastructure required to support development and the Council's position in relation to funding mechanisms such as the Community Infrastructure Levy (CIL) and developer contributions.
 - **Chapter 11 Strategic Sites** detailing an update on the progress of the Council's strategic sites set out in the adopted Development Plan.

The District and its People

3 The District and its People

3.1 This chapter provides a spatial portrait of the District and looks at the population and health profile of the area.

3.1 Geography

- 3.2 The Dover District is situated on the East Kent peninsula and covers an area of 31,982 hectares (ha). The District is bordered by Thanet to the north, Shepway to the south west and Canterbury to the north west. To the south/south east of the District is the English Channel; putting Dover at both the centre of surface travel to and from continental Europe and on the edge of domestic economic activity. See Figure 3.1: Map of the District.
- 3.3 The District contains three main towns: Dover, Deal and Sandwich, and has a large rural area with a variety of villages and smaller settlements. The total population of the district is 113,100 ⁽¹⁾.



Figure 3.1 Map of the District

Dover

Dover is the District's principal town and has a population of 44,390⁽²⁾. The town provides the main convenience and comparison retail offer for the District, and White Cliffs Business Park is one of the key sources of employment in the area. The town is also home to the Port of Dover which is Europe's busiest ferry port and a vital international gateway for the movement of passengers and trade. The Port of Dover is an award-winning cruise port, the second busiest in the UK, hosting some of the world's most prestigious cruise-liners and is an important source of employment in the district. ⁽³⁾.

KCC Bulletin 2014-Based Subnational Population Projections June 2016 2 3

Source Port of Dover website

Deal

3.5 Deal, the second largest town in the District, with a population of 30,100 ⁽⁴⁾, is a seaside town, predominantly residential in nature, with an attractive town centre and good retail offer. Commercial activity tends to be small scale, locally based, and dominated by town centre businesses. The northern part of Deal and the countryside between Deal and Sandwich, is subject to the risk of tidal flooding which is a constraint to development.

Sandwich

3.6 Sandwich, the third largest town, with a population of 7,040 ⁽⁵⁾, is a historic Cinque Port market town, renowned for its medieval street pattern and high concentration of listed buildings. The Discovery Park Enterprise Zone to the north of Sandwich is also a major employment centre, with over 150 resident companies, generating 3,346 jobs. An international golf course lies to the immediate east of the town, and a second golf course of national importance lies to the north east of the town, both of which are important contributors to the local economy and profile of the area.

Rest of the District

- 3.7 The District is connected to the main highways network by the M20/A20 and M2/A2 corridors, which provide a direct connection to London. High speed rail links also connect Dover, Deal, Sandwich and Martin Mill to London and the wider rail network.
- 3.8 The Dover District is a diverse maritime area characterised by contrasting landscapes and a rich heritage. Key features of the district include:
- a variety of natural assets including, 20 miles of coastline, 2,000 hectares (ha) of broad leaved woodland, 2,211 ha of land is designated as Sites of Special Scientific Interest, 28,110 hectares of agricultural land, two main rivers The River Dour and The River Stour; and 391 miles of public rights of way;
- about 6,900 ha (21%) of the District is designated as part of the Kent Downs Area of Outstanding Natural Beauty (AONB) and of this 876 ha (3%) is designated as Heritage Coast;
- the District contains the spectacular Norman Castle at Dover, the Tudor castles
 of Deal and Walmer and the Roman castle at Richborough, as well as around
 46 scheduled monuments, approximately 2,800 listed buildings and 57
 conservation areas; and
- there are a range of sports and leisure facilities on offer in the district including leisure centres, swimming pools, country parks, off road cycle track, gardens, play areas, cinemas, theatres and museums. The district is also famous for its golf courses including the Royal St. George's in Sandwich, which has hosted the Open Championship.

⁴ KCC Bulletin 2014-Based Subnational Population Projections June 2016

⁵ KCC Bulletin 2014-Based Subnational Population Projections June 2016

- **3.9** However, despite its character and location in the prosperous South East Region, the District suffers a number of problems:
- Dover Town has some of the most deprived wards in the country;
- unemployment levels are above the national average;
- parts of the District are at risk from flooding from both fluvial and tidal sources;
- Dover Town Centre is struggling to compete with neighbouring shopping areas, such as Canterbury, which is drawing trade out from Dover;
- traffic congestion associated with the Port of Dover, which also leads to poor air quality; and
- the health of people in Dover is varied compared with the England average. Life expectancy for both men and women is slightly below the England average.

3.2 Population

3.10 This section sets out the population profile of the District, looking at how the population has changed since 2001, comparing the latest population projections for the District to the Core Strategy Indicators for population growth, and how the profile of the District's population is forecast to change in the future.

Changes in Population 2001 - 2014

- 3.11 The Adopted Core Strategy (2010) identifies the importance of population growth in the District, particularly within working age families to support growth in the local economy.
- **3.12** The 2014 Sub-National Population Projections (SNPP) published by the Office of National Statistics (ONS) in June 2016 show that the total population of the District is 113,100 and that the working age population (16-64 years) is 67,700, the non-working age population is 45,400. (6)
- 3.13 Table 3.1 compares the 2014 SNPP with Core Strategy Indicator 1 (population and labour supply growth):

Table 3.1: Dover Population Comparison Figures

Dover Population Comparison Figures						
	Baseline Figure	Core Strategy Target for 2026	Total Population (2014 SNPP)	Difference between 2026 target and 2014 SNPP		
Total Population	104,800 (2007)	111,500	113,100	1,600		

Dover Population	Dover Population Comparison Figures						
Working Age Population (16-64 years)	73,800 (2001)	72,100	67,700	-4,400			

- 3.14 Table 3.1 shows that whilst the total population of the District has already exceeded the Core Strategy target of 111,500 people by 2026, the proportion of working age population has declined and is lower than the level forecast in the Core Strategy (2010). It is clear that the Core Strategy objective in relation to the percentage of working age population in the district has not been met. Additionally, over the same period the District has seen a decline workforce jobs which is an important factor in attracting and retaining working age families to the district. Reasons for a decrease in working age population could also be a result of an overall ageing population across the district. The reasons for the increase in total population in the district are explored below.
- **3.15** Between mid-2001 and mid-2014⁽⁷⁾ the population of the Dover District has risen by approximately 8,400 to reach 113,100. This increase is made up of natural change -800 (with deaths outnumbering births) and an increase from net migration and other changes of 9,200 persons.
- 3.16 Key trends over the 13 year period include:
- whilst annual births have increased and deaths have varied little, natural change is negative and has switched from an annual loss of around 200 between 2001 and 2004, to gains or very modest losses after 2005/06;
- net migration from within the UK has been the main driver of population increase but has varied between gains of over 800 in 2003/04 to a loss of nearly 200 in 2008/09;
- net overseas migration has been positive in most years with a maximum of over 200 in 2009/10;
- regarding the profile of migration into the district, the District loses younger age adults, most likely migrating for university or other 'bright lights'. However, this rebounds in the early 20s and subsequent inward migration is spread though middle ages. There is also some evidence of retirement-related migration at the older ages but this is much less than may be observed elsewhere along the coast. The migration profile is more balanced than would be observed in a true 'retirement' destination district;
- the net result is that the population has risen in all years since 2001 but at very different annual levels varying between less than 50 and over 1,100; and
- the population has aged as the resident population has aged and also due to older in-migration.

Future Population Projections

- **3.17** In the future, for the period 2014 2037 population projections show that the population of the Dover District will increase from 113,100 to 127,200 people (12.4% increase). This is predominantly due to domestic migration flows, as natural change remains negative (i.e. there are more deaths than births each year).
- 3.18 The ONS 2014 SNPP shows that the Dover District will attract nearly 18,500 new residents via migration over the period 2014 2037. It is anticipated that the majority of this will be 'domestic' migration flowing from elsewhere in the UK. By 2036 (the end of the projection period) domestic migration runs at 900 persons per year are anticipated compared to 100 international migrants.
- **3.19** Natural change will however continue to be negative as the ONS 2014 SNPP projections foresee an increase of approximately 550 deaths compared to 480 births per annum between 2014 and 2037.
- **3.20** Figure 3.2 shows the affect of the changed components on the age structure at 2037. The most significant change is the reduction in the projection of persons aged over 90 years. This reduction has a knock-on effect on the household projections, as the elderly living in private households have the highest overall household representative rates. This group also has a high likelihood of requiring residential care. In general, the projection is higher at all other ages.

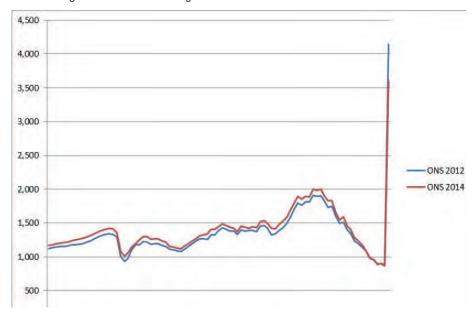


Figure 3.2 Dover District Age Structure at 2037. ONS 2012 SNPP and ONS

Changes in Households

3.21 The 2011 Census revealed that since 2001 the number of households in the Dover District has increased by 9.0%, reaching 48,310 households in total. This compares to the regional average of 8.2% and the national figure of 7.9%. In the District the number of households has risen at a faster rate than the population in

households between 2001 and 2011; implying a decline in the average size of households across Dover District (as is illustrated in Table 3.2), which reflects regional and national trends.

Table 3.2 Change in Average Household Size between 2001 and 2011

Location	Average Household Size in 2001	Average Household Size in 2011
Dover	2.29	2.27
South East Region	2.37	2.34
England	2.38	2.36

3.22 The 2011 Census also indicates that there are more single person households and fewer couple households with dependent children in the District than are recorded regionally and nationally. Furthermore, over the period 2001 to 2011 the main change in household types has been a growth in 'other' households, followed by lone parent households with no dependent children. It is interesting to note however that households with only non-dependent children have increased notably whilst the number of households with dependent children has decreased. This suggests that household formation rates amongst young adults may have reduced.

3.3 Health and Social Wellbeing

3.23 This section provides a health profile of the District, looking at areas of deprivation, life expectancy levels, the general health of the population and what the District's health priorities are.

Indices of Multiple Deprivation

- 3.24 Deprivation is most comprehensively measured by the ONS Index of Multiple Deprivation (IMD) which ranks each of England's LSOAs small areas with populations of around 1,500 people from 1 (most deprived) to 32,844 (least deprived). The IMD combines seven topics to give a broad coverage of ways by which people can be 'deprived', along with more obvious means of deprivation such as income and employment; it encompasses health, education, skills and training, barriers to housing, and living environment and crime.
- 3.25 The English Indices of Deprivation 2015 ⁽⁸⁾ reinforce previously identified patterns of deprivation across the District. See Figure 3.3 below.

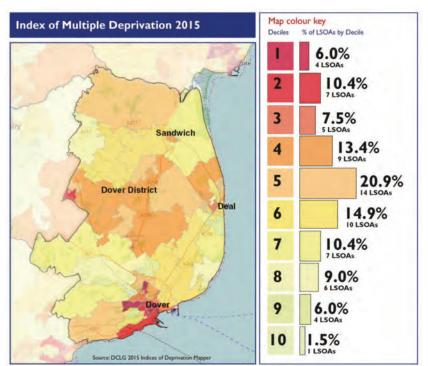


Figure 3.3 Indices of Multiple Deprivation 2015

- 3.26 The District continues to have deprivation 'hot spots' that are amongst some of the most deprived small areas in the country yet are geographically close to some of the least deprived areas in the country. The 4 Lower-layer Super Output Areas (LSOAs) that fall within the most deprived 10% of LSOAs nationally are within the wards of St. Radigunds; Castle; Maxton, Elms Vale and Priory; and Buckland (all within Dover Town), with the LSOA in the St. Radigund's ward also in the top 5% most deprived areas in the country.
- **3.27** From a national perspective, the Dover District is in the most deprived half of local authorities in England.

National rank: 126 (out of 326 English local authority districts) *

Kent rank: 5 (out of 12 Kent local authority districts) *

Number of LSOAs in the most deprived 10% nationally: 04 (out of 67 LSOAs

in the district) **

Number of LSOAs in the most deprived 20% nationally: 11 (out of 67 LSOAs

in the district) **

Number of LSOAs in the least deprived 10% nationally: 01 (out of 67 LSOAs

in the district) **

The highest levels of multiple deprivation are found in the urban areas of Dover

* Where 1 is the most deprived; using the Rank of Average Score

- ** LSOAs (or Lower-layer Super Output Areas) are small geographical areas with approximately 1,500 residents or 650 households
- 3.28 The Core Strategy (2010) Indicator 6 is set to measure social disadvantage. In 2007, the District's national ranking was 142 out of 326 authorities (IMD, 2007), showing that the District's national ranking has fallen over the Plan period (2006-2026) and the District is now considered to be more deprived than in 2007. At County level, the District's ranking has however remained the same, and continues to rank fifth out of the 12 Kent local authority districts/boroughs.
- **3.29** Core Strategy Indicator 6 aims to have 6 LSOAs in the most deprived 20% nationally by 2016 and 0 LSOAs in the most deprived 20% nationally by 2026. This target has not been achieved, as at 2016, there are still 11 LSOAs in the most deprived 20% nationally (out of 67 LSOAs in the District).
- 3.30 This illustrates that the Core Strategy objective has not been met and there has instead been a decline in social disadvantage in the District. From this, it is evident that DDC needs to continue to work closely with other partners for example Kent County Council (KCC) and the NHS to address deprivation in the District. A multi agency approach to this important issue is essential as the Planning Department alone cannot influence all of the required strands of deprivation.

Health Profile

- **3.31** Table 3.3 shows how the health of people in this area compares with the rest of England.
- 3.32 It should be noted that:
- Red value indicates a value significantly worse than the England Value

- Amber value indicates a value that is not significantly different from the England Value
- Green value indicates a value that is significantly better than the England Value but may still be an important public health problem.

Table 3.3 Source Public Health England 2017

Health Summary for Dover 2016							
Domain	Indicator	Period	Local No total count	Dover District Value	England Value	England Worst	England Best
Our Communities	1 Deprivation score (IMD 2015)	2015	n/a	21.6	21.8	42.0	5.0
	2 Children in low income families (under 16s)	2014	4,380	22.9	20.1	39.2	6.6
	3 Statutory homelessness	2015/16	15	0.3	0.9		
	4 GCSEs achieved	2015/16	617	53.7	57.8	44.8	78.7
	5 Violent crime (violence offences)	2015/16	2,155	19.1	17.2	36.7	4.5
	6 Long term unemployment	2016	285	4.2	3.7	13.8	0.4
Children's and young people's health	7 Smoking status at time of delivery	2015/16	181	16.3	10.6	26.0	1.8
	8 Breastfeeding initiation	2015/16	731	х	74.3	47.2	92.9
	9 Obese children (Year 6)	2015/16	232	21.5	19.8	28.5	9.4
	10 Alcohol-specific hospital stays (under 18)	2013/14 - 15/16	15	21.9	37.4	121.3	10.5
	11 Under 18 conceptions	2015	53	26.3	20.8	43.8	5.4
Adults' health and lifestyle	12 Smoking prevalence in adults	2016	n/a	17.7	15.5	25.7	4.9

Health Summary for Dover 2016							
Domain	Indicator	Period	Local No total count	Dover District Value	England Value	England Worst	England Best
	13 Percentage of physically active adults	2015	n/a	56.4	57.0	44.8	69.8
	14 Excess weight in adults	2013 - 15	n/a	67.6	64.8	76.2	46.5
Disease and poor health	15 Cancer diagnosed at early stage	2015	275	48.2	52.4	39.0	63.1
	16 Hospital stays for self-harm	2015/16	202	192.9	196.5	635.3	55.7
	17 Hospital stays for alcohol-related harm	2015/16	617	531.5	647	1163	374
	18 Recorded diabetes	2014/15	6,251	7.1	6.4	9.2	3.3
	19 Incidence of TB	2013 - 15	12	3.5	12.0	85.6	0.0
	20 New sexually transmitted infections (STI)	2016	309	448.7	795	3288	223
	21 Hip fractures in people aged 65 and over	2015/16	151	606.8	589	820	312
Life expectancy and causes of death	22 Life expectancy at birth (Male)	2013 - 15	n/a	79.3	79.5	74.3	83.4
	23 Life expectancy at birth (Female)	2013 - 15	n/a	82.6	83.1	79.4	86.7
	24 Infant mortality	2013 - 15	15	4.3	3.9	8.2	0.8
	25 Killed and seriously injured on roads	2013 - 15	123	36.3	38.5	103.7	10.4

Health Summ	Health Summary for Dover 2016							
Domain	Indicator	Period	Local No total count	Dover District Value	England Value	England Worst	England Best	
	26 Suicide rate	2013 - 15	27	8.9	10.1	17.4	5.6	
	27 Smoking related deaths	2013 - 15	N/a	N/a	283.5			
	28 Under 75 mortality rate: cardiovascular	2013 - 15	238	70.9	74.6	137.6	43.1	
	29 Under 75 mortality rate: cancer	2013 - 15	486	142.6	138.8	194.8	98.6	
	30 Excess winter deaths	Aug 2012 - Jul 2015	208	17.7	19.6	36.0	6.9	

- 3.33 The above table illustrates that the health of people in the Dover District is varied compared with the England average, with more red and amber lights, than green. Key areas of concern include:
- 23% (4,400) of children live in low income families;
- in Year 6, 21.5% (232) of children are classified as obese:
- low levels of GCSE attainment worse than the national average;
- estimated levels of adult excess weight are worse than the England average;
- high levels of smoking related deaths worse than the average for England.
 Estimated levels of adult smoking are also worse than the England average;
- the rate of violent crime is worse than average:
- levels of teenage pregnancy are worse than the England average; and
- life expectancy for both men and women is slightly lower than the England average. However, life expectancy is 7.7 years lower for men and 2.7 years lower for women in the most deprived areas of Dover than in the least deprived areas.
- **3.34** Given this, the health priorities in Dover include improving life expectancy by preventing suicide and heart disease and reducing smoking prevalence, improving teenage pregnancy rates, and improving physical activity in children and adults. The majority of these issues fall outside the remit of town planning but clearly there is a need to work closely with relevant health partners to establish ways in facilitating healthier lifestyles across the district.

4 Planning for the Future

4.1 This chapter summarises the work that the Council is undertaking to plan for the future of the District and sets out progress with the preparation of the new District Local Plan. Furthermore, the chapter also summarises progress made against the LDS, how the Council is working with parish councils to deliver neighbourhood plans and how the Council is meeting its obligation under the duty to co-operate.

4.1 Current Planning Policies

- **4.2** Decisions on planning applications are taken in accordance with adopted planning policies, unless material considerations indicate otherwise. The Development Plan for the District comprises:
- KCC Minerals and Waste Local Plan 2013 2030 (2016);
- The Adopted Core Strategy (2010);
- The Land Allocations Local Plan (2015);
- Worth Neighbourhood Plan (2015);
- Saved Local Plan Policies (2002); and
- Policies Map.
- 4.3 The Council has also produced a number of Supplementary Planning Documents (SPDs) and guidance, which expand on policies in the Development Plan or cover specific areas of the District. The adopted SPDs and Guidance include:
- Whitfield Masterplan;
- Affordable Housing SPD and Addendum;
- The Kent Design Guide 05/06;
- Dover Western Heights Masterplan;
- Kingsdown Conservation Area Character Appraisal;
- Dover District Heritage Strategy;
- Affordable Housing Rural Exception Schemes;
- Aylesham Masterplan;
- Buckland Mill Planning Brief;
- Dover Town Centre Conservation Area Character Appraisal;
- St James's Area Dover Planning Brief;
- Security Measures for Retail and Commercial Premises;
- York Street Site Dover Planning Brief;
- Flat Conversion Guidelines:
- Walmer Design Statement; and
- Preston Village Design Statement.

4.2 Local Plan Review

4.4 The Council is starting work on a new District Local Plan which will guide the future growth and development of the District to 2037.

What is the Local Plan?

- **4.5** The new District Local Plan is an extremely important document for the future of the Dover District. It will be the blueprint for growth in the District; contain the over-arching planning strategy for the District; identify sites where development will happen over the next 20 years; and will guide decisions on planning applications. The new District Local Plan will comprise:
- a vision for the future of the District;
- the amount of housing, employment and retail development needed in the District;
- strategic policies;
- development management policies;
- site allocations; and
- policies map.
- 4.6 The new District Local Plan must comply with government policy and be justified by evidence. Once adopted, it will replace the Dover District Core Strategy (2010), Saved Policies from the 2002 Local Plan and the Land Allocations Local Plan (2015) (together known as the Development Plan) and will cover the period from 2014 to 2037.

What is the process of preparing a District Local Plan

4.7 The process of producing a Local Plan involves the following stages:

Local Plan Preparation Process

1. Evidence gathering (ongoing)

The Council is in the process of preparing a number of studies to support the new District Local Plan, see table 4.2. The Council will carry out both formal and informal engagement with a range of stakeholders as the preparation of the new District Local Plan and evidence base documents advances.

2. Call for Sites (completed summer 2017)

As part of the preparation of the Housing and Employment Land Availability Assessment (HELAA) the Council undertook a 'call for sites' exercise in the summer of 2017 inviting developers, land owners, agents and the local community to submit sites to the Council for assessment in order to ascertain whether they are suitable for inclusion within the Local Plan. Any sites that have been submitted will be assessed by the Council in the new year in order to determine their suitability, availability, achievability and deliverability. Such sites will also be subject to a SA/HRA.

3. Regulation 18 - Issues and Options consultation (October/November 2018)

The Council will consult on the scope of the issues that the new District Local Plan will need to address and the potential strategy for responding to such issues, in accordance with Regulation 18 of the Town and Country Planning (Local Planning) (England) Regulations 2012.

Responses received as part of this consultation will then be reviewed and be used to help inform the development of a draft District Local Plan.

4. Preparation of the Local Plan (December 2018 - August 2019)

Following on from the issues and options consultation the Council will start to prepare a draft Local Plan. The District Local Plan will be prepared in consultation with key stakeholders and will incorporate key findings from the Council's evidence base.

5. Regulation 19 - Publication version of the Local Plan (September/October 2019)

In accordance with Regulation 19 of the Town and Country Planning (Local Planning) (England) Regulations 2012, the Council will publicise the version of the Local Plan to be submitted to the Planning Inspectorate for examination. The publication version of the District Local Plan, will include a vision for the future of the Dover District; a set of strategic policies allocating land for future housing, employment, retail development, as well as green infrastructure and open space;

and development management policies. Any representations submitted at this stage of the process will be forwarded to an independent Inspector who will be appointed to examine the Local Plan.

6. Submission of Local Plan to the Secretary of State for examination (January 2020)

Having received any representations on the publication version of the Local Plan, the Council will submit the Plan and any proposed changes it considers appropriate along with supporting documents to the Planning Inspectorate for examination on behalf of the Secretary of State.

7. Examination of the Local Plan by a Planning Inspector (April/May 2020)

The examination commences upon submission of the Local Plan to the Planning Inspectorate and concludes when the Inspector's Report is issued to the LPA. During the formal examination process, a Planning Inspector will assess whether the Local Plan has been prepared in line with the relevant legal requirements (including the duty to cooperate) and whether it meets the tests of 'soundness' contained in the NPPF (2012). The Inspector will consider the representations received during the Regulation 19 consultation, and where appropriate, will invite individuals or organisations who submitted representations to appear at examination hearings. Following the examination, the Inspector will produce a report in order to determine whether or not the plan can be considered to be 'sound'. This report may include 'main modifications' to the District Local Plan where the Inspector feels that these are necessary to ensure that the Plan is sound.

8. Adoption of the Local Plan (July 2020)

The final stage in the plan making process is the formal adoption of a Plan. In accordance with the Council's constitution, the adoption of the District Local Plan must take place at a meeting of Full Council. Following adoption, the District Local Plan will become the main document against which decisions on planning applications will be made.

4.8 The timetable for the preparation of the new District Local Plan is set out in the Council's LDS (September 2017) and can be downloaded via the following w e b s i t e : https://www.dover.gov.uk/Planning/Planning-Policy-and-Regeneration/Plan-Monitoring/Local-Development-Schemeaspx

Key Challenges for the Local Plan

- **4.9** Looking to the future there are a number of key challenges that the District Local Plan must address:
- to provide 12,167 new homes by 2037 to meet the Objectively Assessed Need for housing identified in the SHMA (2017);

- identify sufficient land to meet future development needs over the next 20 years;
- identify and deliver key infrastructure to support future growth;
- to promote good transport links both within the district, and beyond;
- to tackle congestion, air quality and provide more sustainable transport alternatives in the district;
- provide sufficient employment land to deliver the projected 2,700 jobs forecast to be delivered in the district over the period to 2037 to strengthen the District's economic position in East Kent;
- provide improved education and training facilities to ensure that local people are better equipped to join the workforce;
- strengthen Dover town centre building on the momentum that is being created by the DTIZ development;
- the need to plan for an ageing population;
- tackle deprivation in the district and address health inequalities;
- meet the challenge of climate change by considering setting targets for renewables and low carbon energy; and
- to deliver growth in the district whilst preserving and enhancing the District's key natural and historical assets.

What the Local Plan will Cover?

- **4.10** It is proposed that the Local Plan will comprise the following sections:
- an introduction to Local Plans, a description of the district in 2017 and the challenges it faces;
- the overarching spatial strategy for the district, including the key diagram, vision, targets for growth, growth delivery strategy and approach to delivering healthy and sustainable communities;
- topic specific policies, including development management policies;
- settlement and site specific policies; and
- implementation and monitoring.

4.3 Planning Documents Under Preparation

4.11 The Council is currently in the process of producing a number of new planning documents (see Table 4.1); updating the evidence base that supports the Local Plan; and proactively working with parish councils to bring forward Neighbourhood Plans in the District. This section provides an update on the Council's progress with bringing forward these documents:

Progress Against the Local Development Scheme

4.12 In March 2017 the Council's Cabinet made the decision to proceed with a review of the current Core Strategy (2010) and Land Allocations Local Plan (2015), and produce a new NPPF compliant District Local Plan.

- **4.13** Since the LDS was adopted in March 2017, the Council has had legal advice regarding the preparation of a Dover Waterfront Masterplan. It was advised that the Masterplan cannot be prepared as a SPD and must instead be a standalone Development Plan Document. As a result, the Council adopted a revised LDS in September 2017, which includes a revised timetable for the production of the Dover Waterfront Area Action Plan (AAP), as well as the District Local Plan and therefore supersedes the LDS dated March 2017.
- 4.14 The current and previous LDSs are available to view on the Council's website: https://www.dover.gov.uk/Planning/Planning/Policy-and-Regeneration/Plan-Monitoring/Local-Development-Scheme.aspx
- **4.15** Table 4.1 sets out the timetable for the preparation of the documents in the current LDS (September 2017) and notes the Council's progress against meeting key milestones.

Table 4.1 Progress Against the LDS

Planning Document	Timetable	Progress Against Meeting Timetable
District Local Plan (including SA and HRA)	Reg 18 Consultation: Oct/Nov 2018 Reg 19 Consultation (publication): Sept/Oct 2019 Submission: Jan 2020 Examination: Apr/May 2020 Adoption: Jul 2020	Work is underway on the preparation of the District Local Plan. The Council has commissioned a number of studies to support the preparation of the Local Plan (see below) and also undertook a 'call for sites' consultation from June to August 2017 inviting landowners and developers to put forward land for development for the Plan period (2014-2037). A Local Plan Engagement Strategy has been produced which sets out how the Council will engage residents, businesses and key stakeholders in the preparation of the Local Plan. The Council has also set up a Planning Advisory Group to steer the production of the Local Plan, the agenda and minutes of which are available to view online.

Planning Document	Timetable	Progress Against Meeting Timetable
Dover Waterfront AAP	Reg 18 Consultation: Jan/Feb 2018 Reg 19 Consultation(publication): Jun/Jul 2018 Submission: Oct 2018 Examination: Jan 2019 Adoption: Jun 2019	The previous version of the LDS identified the Dover Waterfront AAP as being progressed as either a SPD or a residual Local Development Document (LDD). As a result of a recent High Court case, it has become clear that work on the Dover Waterfront AAP and the associated public realm works cannot be prepared as a SPD or as a residual LDD because the emerging proposals involve land beyond that allocated under Policy CP8 to accommodate a cable car connection from the town centre to Dover Castle and proposals for new development along the new Marina Curve. Without the inclusion of these it would not have the added advantage of enabling the scheme to make a really positive contribution to the regeneration of the town. As a result of this, the proposals need to be prepared as a Development Plan Document and examined by an independent Inspector on behalf of the Secretary of State before it can be adopted by the Council. Once it has been adopted by the Council it will have the same planning status as the District Local Plan and will form part of the Council's new Development Plan.
Statement of Community Involvement	Consultation: Jun/Jul 2017 Adoption: Sept 2017	The Statement of Community Involvement (SCI) was agreed by the Council on the 9th May 2016. The SCI will be updated to reflect the changes introduced by the Neighbourhood Planning Act 2017.
Waterloo Crescent Conservation	Consultation: Mar 2017 Adoption: May 2017	Following consultation in early 2017, the Waterloo Crescent Conservation

Planning Document	Timetable	Progress Against Meeting Timetable
Area Character Appraisal		Area Character Appraisal was adopted in May 2017.
South Barracks Conservation Area Character Appraisal	Consultation: May/Jun 2017 Adoption: Nov 2017	A consultation on the South Barracks Conservation Area Character Appraisal was held between 15th August and 25th September 2017. It is anticipated that the South Barracks Conservation Area Character Appraisal will be adopted in November 2017.

4.16 Whilst the Council is committed to bringing forward all the documents set out in the LDS, some milestones have been missed, due to the need for a change in the approach towards the work on the Dover Waterfront AAP, resource constraints and competing priorities.

Evidence Base Update

- **4.17** The NPPF (2012) places responsibility on each LPA to "ensure that the Local Plan is based on adequate, up-to-date and relevant evidence about the economic, social and environmental characteristics and prospects of the area".
- **4.18** The Council is in the process of updating the following evidence base studies to support the preparation of the new District Local Plan:

Table 4.2 Completed evidence base studies

Evidence Base Study		Description
Completed evide	nce base stud	lies
Indoor Sports Facilities Study	The Sports Consultancy Jul 2016	This study sets out an audit and assessment of indoor sports facilities, providing an understanding of current demand and future supply of indoor sporting facilities, as well as recommendations in delivering sporting outcomes for the Dover District.

Evidence Base Study		Description
Strategic Housing Marking Assessment (SHMA)	Peter Brett Associates Feb 2017	The Council, working jointly with Shepway District Council, commissioned Peter Bretts Associates to undertake a SHMA to identify the OAN for the Dover District for the period 2014-2037, in accordance with the NPPF (2012). This study will be used to underpin the preparation of the new District Local Plan.
Economic Development Needs Assessment (EDNA)	Nathaniel Lichfield & Partners Mar 2017	This study assesses and evidences the need for economic development in the District and identifies the amount of employment land required in the district to support housing growth.
Water for Sustainable Growth Study	Aecom Jul 2017	KCC, along with the Districts commissioned Aecom to identify the water related constraints to growth across the region and to assess whether growth can be delivered within these constraints. The study also looked at the ability of lowering the cost of water related infrastructure.
Dover Air Quality Study	Bureau Veritas Sept 2017	This study assesses the potential air quality impacts on the future development proposals in Dover and sets out an understanding of the potential effect of local pollution concentrations of NO2 and PM10 both on and around site allocations in the adopted Development Plan. This work will also be used to inform the preparation of the Dover Waterfront AAP.
East Kent Growth Framework	Nathaniel Lichfield & Partners Aug 2017	This document is an update of the East Kent Growth Plan (2013) and identifies the opportunities and challenges for East Kent, defines the strategic objectives underpinning the future strategy for growth for East Kent, as well as investment priorities required to deliver such strategic objectives.
Ongoing evidenc	e base studies	s
Dover Transport Study	WSP & Peter Brett Associates	WSP/PB have been appointed by DDC, KCC Highways, Dover Harbour Board (DHB) and Highways England to update the existing transport modellings (e.g. 2007 VISSUM

Evidence Base Study		Description
		transport model) by re-validating existing data and any development that has already happened/is in the pipeline since 2007. This updated model has now been agreed and signed off by Highways England and KCC Highways in conjunction with DDC, to give a Present Year Validated Model that can be used for a range of issues such as identifying highway improvements to Dover Town Centre and assessing the impact of development proposals on the road network. Work on this commission has been put on hold until the distribution of proposed development is known.
Deal Transportation Model	WSP & Peter Brett Associates	DDC in partnership with KCC and Highways England has commissioned WSP/PB to develop a transport model of Deal. The model will be developed by extending the existing Dover Transport Model to cover all the key roads, in and around Deal. As part of the model development, WSP will survey traffic flows to help identify issues such as 'pinch points' and 'rat running'. This information will help to assess the need for new transport infrastructure including possible improved connectivity between Dover and Deal. The model will also be used to assess the suitability of sites put forward by landowners.
		Alongside the modelling work, WSP in partnership with LDA Design will undertake a detailed analysis of the North Deal area. This is a key commitment in the Council's dopted Core Strategy (2010) and will investigate whether place-making and infrastructure solutions can be found to benefit existing residents and identify opportunities to create further development.
Housing and Economic Land Availability Assessment (HELAA)	DDC	The Council is currently undertaking a HELAA to identify sites for housing, employment and retail uses in the District in accordance with the methodology set out in the Planning Practice Guidance. As part of this study, a 'call for sites' exercise was undertaken from June to August

Evidence Base Study		Description
		2017. In the new year officers will assess the suitability, deliverability, availability and acheivability of each site. This work will help inform the scale and distribution of growth across the District required to meet its requirements.
Retail and Town Centre Needs Assessment	Carter Jonas	Carter Jonas has been appointed to undertake an assessment of the retail and town centre needs of the District. This study is currently ongoing and will review the existing retail hierarchy, assess the health of the District's town centres and identify the need for retail and leisure floorspace in the District.
Strategic Flood Risk Assessment	Herringtons	The Council has commissioned Herringtons to undertake a SFRA in accordance with the NPPF (2012) and PPG. This study is ongoing and will update the 2007 SFRA and will assess the flood risk from all types of flooding, taking into account the existing climate and predicted changes in climate, and will allow the Council to identify sustainable locations for development away from flood risk areas. It will also review Coastal Change Management Areas.
Sustainability Appraisal and Habitats Regulations Assessment	Land Use Consultants	Land Use Consultants have been commissioned to to undertake a Sustainability and Habitats Regulations Assessment in accordance with the NPPF (2012) and PPG to support the preparation of the Local Plan. This study is ongoing and will consider and identify the likely effects of the District Local Plan, and assess the extent to which the District Local Plan, when judged against alternatives, will help to achieve environmental, economic and social objectives.
Green Infrastructure Strategy	DDC	The Council is in the process of updating the Green Infrastructure Strategy to support the Local Plan. The Green Infrastructure Strategy will review existing GI provision in the District and identify where new GI assets are required to support growth.

Evidence Base Study		Description
Landscape Character Assessment (LCA)	DDC	The Council is currently undertaking a LCA of the Dover District. This work will look at the different landscape character areas across the District and will be used to inform the preparation of the District Local Plan.
Gypsy, Travellers and Travelling Showpeople Accommodation Needs Assessment	Arc4	The Council has commissioned Arc4 to undertake a Gypsy, Traveller and Travelling Showpeople Accommodation Needs Assessment to identify the number of new Gypsy and Traveller pitches required in the District over the Plan period. This study is ongoing and forms part of a Kent wide study that will identify the need for Gypsy and Traveller accommodation across the county.

Community Consultation

- **4.19** The NPPF (2012) emphasises the need to involve all sections of the community in plan-making. The Council also has a legal duty to consult residents and businesses when appropriate and legislation prescribes who must be consulted at different stages of document preparation.
- **4.20** The Dover District SCI is the means by which the Council aims to facilitate this. The Council's SCI was adopted in May 2016, and identifies who the Council will consult and how they will be consulted as part of the plan making process to ensure plans are as easy to access and understand as possible.
- **4.21** The Council has held the following consultations on key planning documents during the monitoring period:
- Nelson Street Conservation Area Character Appraisal: Consultation on the Nelson Street Conservation Area Character Appraisal has held between 7th October 2016 and 18th November 2016. Four representations were received. The Nelson Street Area Character Appraisal was formally adopted by the Council as a LDD in January 2017.
- Waterloo Crescent Conservation Area Character Appraisal: Consultation on the Waterloo Crescent Conservation Area Character Appraisal was held between 26th January 2017 and 9th March 2017. A total 26 representations were received. The Waterloo Crescent Conservation Area Character Appraisal was formally adopted by the Council in May 2017.

Neighbourhood Planning

- **4.22** The Localism Act 2011 enables local communities to produce Neighbourhood Plans to support development in their area. Upon adoption by the Council, such plans will hold the same weight as other Development Plan documents for the District.
- **4.23** The first stage in producing a Neighbourhood Plan is to designate a Neighbourhood Area. As it stands, there are currently five parish councils in the district with Neighbourhood Area designations who are at different stages of the planning process:
- Worth the Worth Neighbourhood Plan was adopted in January 2015 and now forms part of the Development Plan for the District.
- Ash the Parish Council is currently in the process of preparing a Neighbourhood Plan for the area.
- Sandwich Neighbourhood Area designated.
- St Margaret's at Cliffe Neighbourhood Area designated.
- **Shepherdswell with Coldred** the Parish Council has taken the decision not to proceed with preparing a Neighbourhood Plan.
- **4.24** The Local Authority has a duty to support groups with the preparation of their Neighbourhood Plans and officers will continue to support parishes with the Neighbourhood Planning process.
- 4.25 Neighbourhood plan policies remain in force until the plan policy is replaced.

Worth

4.26 Whilst there is no requirement to review or update an adopted neighbourhood plan, PPG highlights that communities in areas where policies in an adopted neighbourhood plan have become out of date may decide to update their plan, or part of it. The Worth Neighbourhood Plan was adopted in January 2015. To date, there has been no indication of the intention to review the policies in this plan and therefore, this settlement will be considered as part of the Local Plan review.

Ash

4.27 In the case of Ash, the local community has started work on the preparation of a Neighbourhood Plan for the designated area. Depending on the stage that they reach in the process, a decision will need to be made as to whether to include this particular settlement in the Local Plan review.

Sandwich and St Margaret's at Cliffe

4.28 With regard to Sandwich and St Margaret's at Cliffe, whilst neighbourhood areas have been designated, the preparation of neighbourhood plans have not yet commenced and therefore as it stands both settlements will be included in the Local Plan review.

Shepherdswell and Coldred

4.29 As the Parish Council has taken the decision not to progress with the preparation of a neighbourhood plan, this settlement will be considered as part of the Local Plan review.

4.4 Duty to Co-operate

- **4.30** The duty to co-operate was introduced in the Localism Act 2011 and places a legal duty on LPAs to engage constructively, actively and on an on-going basis to maximise the effectiveness of local plan preparation relating to strategic cross-boundary matters.
- **4.31** Paragraph 156 of the NPPF identifies the following as strategic issues requiring cooperation:
- the need for and provision of homes and jobs in an area;
- the provision of retail, leisure and other commercial development;
- the provision of infrastructure for transport, telecommunications, waste management, water supply and waste water treatment, flood risk management, the provision of minerals, and energy supply;
- the provision of infrastructure for health, security, community wellbeing and culture;
- Climate Change mitigation and adaption; and
- the conservation and enhancement of the natural and historic environment.
- **4.32** A full list of 'duty to cooperate bodies' is set out in Part 2 of the Local Plan Regulations 2012, and DDC's main duty to cooperate bodies are listed below. However, the nature of the duty means that it would never be possible to produce an exhaustive list:
- Kent and Medway Planning Authorities
- Civil Aviation Authority
- Environment Agency
- Greater London Authority
- Highways England
- Historic England
- Homes and Communities Agency
- South East Clinical Commissioning Group
- Canterbury and Coastal Clinical Commissioning Group
- Natural England
- Office of Rail and Road
- Transport for London

- **4.33** The Council is also required to 'have regard to' the Local Enterprise Partnership (LEP) ⁽⁹⁾ and Local Nature Partnership (LNP) ⁽¹⁰⁾ for Kent and Essex when drawing up policies and plans. Both now have an important role in strategic planning and a close working relationship is therefore crucial.
- **4.34** The Council also consults a number of other organisations on planning matters examples include the District's town and parish councils, and bodies such as Thames Water and Sport England. Whilst not a part of the duty to cooperate, ongoing engagement with these bodies is integral to delivering high quality development in the area.

Memorandum of Understanding

- **4.35** In February 2016, the Council adopted a Memorandum of Understanding (MOU) in respect of the duty to cooperate between the East Kent Regeneration Board members. This includes:
- Ashford Borough Council (ABC)
- Canterbury City Council (CCC)
- Shepway District Council (SDC)
- Thanet District Council (TDC)
- Dover District Council; and
- Kent County Council (KCC)
- **4.36** The MOU does not override the statutory duties and powers of the identified parties. It is not legally binding nor is it intended to cover every detailed aspect of their relationships; rather it is a statement of principles to guide relations between the parties and provide a set of workable ground rules for early discussion and co-operation in addressing strategic and cross-boundary issues.

The Duty to Cooperate in Practice

- **4.37** The Council has continued to co-operate with other LPAs in Kent and key stakeholders in planning for the District's future. This has involved a number of meetings over the monitoring period which are shown in the table 4.2.
- **4.38** The Richborough Connection National Significant Infrastructure Project (NSIP) continued in this AMR monitoring period with a series of joint meetings between National Grid, DDC,TDC, CCC and KCC. The NSIP was granted consent by the Secretary of State for Business, Energy and Industrial Strategy in August 2017 which falls outside the monitoring period.

⁹ The LEP is responsible for bidding for and prioritising infrastructure investment

¹⁰ LNP are partnerships of a broad range of local organisations, businesses and people who aim to help bring about improvements in their local natural environment

Table 4.3 Evidence of the Duty to Cooperate

Date	Meeting	Attendees	Relevant Local Plan Documents	Key Outcomes
05/04/2016	SHMA Inception Meeting with PBA	PBA/DDC/SDC	Local Plan Review	Meeting between DDC/SDC and PBA Consultants to discuss and agree the way forward with the commission and what issues need to be addressed in the SHMA.
27/04/2016	Richborough ConnectionPproject	National Grid, DDC/CCC/TDC and KCC	NSIP	Regular meeting with National Grid to discuss the Nationally Significant Infrastructure Project
18/05/2016	Richborough Connection Project	National Grid, DDC/CCC/TDC and KCC	NSIP	Regular meeting with National Grid to discuss the Nationally Significant Infrastructure Project
08/06/2016	Richborough Connection Project	National Grid, DDC/CCC/TDC and KCC	NSIP	Regular meeting with National Grid to discuss the Nationally Significant Infrastructure Project
13/06/2016	Richborough Connection Project	National Grid, DDC/CCC/TDC and KCC	NSIP	Regular meeting with National Grid to discuss the Nationally Significant Infrastructure Project
15/06/2016	SHMA Duty to Co-operate Workshop	DDC/CCC/TDC/SDC and Ashford Borough Council	Local Plan Review	Information shared with neighbouring local planning authorities on the initial findings of the SHMA.
20/06/2016	Richborough Connection Project	National Grid, DDC/CCC/TDC and KCC	NSIP	Regular meeting with National Grid to discuss the Nationally Significant Infrastructure Project

Date	Meeting	Attendees	Relevant Local Plan Documents	Key Outcomes
22/06/2016	Duke of York's Roundabout LEP bid	DDC/KCC	Core Strategy	Meeting to discuss and agree a bid to LEP on improvements that are needed to the Duke of York's Roundabout which is an important component of the Dover Transportation Study.
22/06/2016	SHMA meeting	PBA/DDC/SDC/KCC	Local Plan Review	Meeting to discuss the Objectively Assessed Need figure for affordable housing.
11/07/2016	Richborough Connection Project	National Grid, DDC/CCC/TDC and KCC	NSIP	Regular meeting with National Grid to discuss the Nationally Significant Infrastructure Project
13/07/2016	SHMA meeting	DDC/TDC and GVA	Local Plan Review	Meeting to discuss the initial findings from the SHMA and to discuss the initial recommendations from PBA Consultants that Dover district is best placed in a Shepway and Dover Housing Market Area (HMA) rather than a Thanet, Canterbury and Dover HMA.
25/07/2016	Dover Transport Strategy	DDC/KCC	Local Plan Review	Meeting to update KCC on various development proposals that are happening in the District and implications for KCC highways.
27/07/2016	Richborough Connection Project Examination	National Grid, DDC/CCC/TDC and KCC	NSIP	Regular meeting with National Grid to discuss the Nationally Significant Infrastructure Project

Date	Meeting	Attendees	Relevant Local Plan Documents	Key Outcomes
28/07/2016	Richborough Connection Project Examination	National Grid, DDC/CCC/TDC and KCC	NSIP	Regular meeting with National Grid to discuss the Nationally Significant Infrastructure Project
29/07/2016	Richborough Connection Project Examination	National Grid, DDC/CCC/TDC and KCC	NSIP	Regular meeting with National Grid to discuss the Nationally Significant Infrastructure Project
11/08/2016	East Kent Duty to Co-operate Meeting	DDC/CCC/TDC/SDC and ABC	Core Strategy, Land Allocations Local Plan and Local Plan Review	Regular Duty to co-operate meeting with neighbouring local planning authorities to discuss and agree a range of cross boundary issues.
18/08/2016	Richborough Connection Project	National Grid, DDC/CCC/TDC and KCC	NSIP	Regular meeting with National Grid to discuss the Nationally Significant Infrastructure Project
08/09/2016	East Kent Growth Framework	DDC/SDC/TDC/CCC and Lichfields	Local Plan Review	Meeting to update East Kent local authorities on the emerging findings from the Lichfield East Kent Growth Plan

Date	Meeting	Attendees	Relevant Local Plan Documents	Key Outcomes
27/09/2016	Richborough Connection Project	National Grid, DDC/CCC/TDC and KCC	NSIP	Regular meeting with National Grid to discuss the Nationally Significant Infrastructure Project
29/09/2016	Richborough Connection Project	National Grid, DDC/CCC/TDC and KCC	NSIP	Regular meeting with National Grid to discuss the Nationally Significant Infrastructure Project
05/10/2016	EDNA - Duty to Co-operate Workshop	DDC/CCC/SDC/TDC/ABC and Lichfields	Local Plan Review	A Duty to co-operate meeting with neighbouring local planning authorities to discuss the initial findings from the EDNA
10/10/2016	Richborough Connection Project	National Grid, DDC/CCC/TDC and KCC	NSIP	Regular meeting with National Grid to discuss the Nationally Significant Infrastructure Project
12/10/2016	Dover Transportation Study Meeting	DDC/KCC/WSP, Highways England and Dover Harbour Board	Local Plan Review	Steering Group meeting with WSP to discuss progress on the Dover Transportation Study and to agree the next steps.
17/10/2016	East Kent Growth Framework	DDC/SDC/TDC/CCC and Lichfields	Local Plan Review	Meeting to update East Kent local authorities on the emerging findings from the Lichfield East Kent Growth Plan

Date	Meeting	Attendees	Relevant Local Plan Documents	Key Outcomes
09/11/2016	Richborough Connection Project	National Grid, DDC/CCC/TDC and KCC	NSIP	Regular meeting with National Grid to discuss the Nationally Significant Infrastructure Project
10/11/2016	Richborough Connection Project	National Grid, DDC/CCC/TDC and KCC	NSIP	Regular meeting with National Grid to discuss the Nationally Significant Infrastructure Project
16/11/2016	East Kent Growth Framework	DDC/SDC/TDC/CCC and Lichfields	Local Plan Review	Meeting to update East Kent local authorities on the merging findings from the Lichfield East Kent Growth Plan
12/12/2016	Kent Water Study	DDC/KCC/SDC/TDC and CCC	Local Plan Review	Meeting to discuss the emerging findings from the Kent Water Study and the implications for the District.
02/02/2017	SFRA	DDC and Environment Agency	Local Plan Review	Meeting with the EA to discuss and agree the draft brief for the Strategic Flood Risk Assessment that will be used to inform the Local Plan Review.
22/02/2017	East Kent Duty to Co-operate Meeting	DDC/CCC/TDC/SDC and ABC	Core Strategy, Land Allocations Local Plan and Local Plan Review	Regular Duty to co-operate meeting with neighbouring local planning authorities to discuss and agree a range of cross boundary issues.

Date	Meeting	Attendees	Relevant Local Plan Documents	Key Outcomes
24/02/2017	Thanet Local Plan Meeting	DDC/TDC	Thanet Local Plan	Meeting between DDC and TDC to discuss the representations submitted to the TDC Local Plan
21/03/2017	Presentation to Health and Wellbeing Board	DDC	Local Plan Review	Presentation to the health and well being board.

Update on Neighbouring Local Plans

Ashford Borough Council

4.39 The Borough Council consulted on a draft version of its Local Plan 2030 between the 15 June and 10 August 2016. Additionally, the Borough Council consulted on the proposed main changes to the Local Plan 2030 in July 2017 and has recently consulted on a number of new housing allocations in order to meet an updated OAN figure.

Canterbury City Council

- 4.40 The Council submitted a number of representations during the preparation of the City Council's Local Plan. The most notable concern related to the impact of CCC's proposals for additional retail development at Wincheap and the need for CCC to undertake an impact assessment at the Plan-making stage in order to fully assess and understand the potential implications of the proposed additional retail floorspace at Wincheap on the District. The City Council submitted its Local Plan for examination in November 2014. Representations were considered and recognised by the Inspector who was conducting the Local Plan Examination and they were dealt with in a slightly different way to DDC's representation as the impact of additional retail development at Wincheap will now be assessed at the planning applications stage.
- **4.41** The adoption of the Canterbury Local Plan is now at the High Court as a challenge has been submitted on air quality grounds.

Shepway District Council

- **4.42** The District Council's Core Strategy was adopted in 2013. SDC is now in the process of producing a follow-on Places and Policies Local Plan and has commenced a partial review of its Core Strategy. SDC consulted on its Places and Policies Local Plan 'Preferred Options' document on 7th October 2016 for a six week period that closed on the 18th November. The Places and Policies Local Plan identifies sites for future development to meet the requirements in the adopted Core Strategy (2013) and also set out development management policies to guide this development.
- **4.43** SDC has announced its intention to build a garden town at Otterpool Park which could accommodate up to 12,000 new homes. The Government has awarded £155,000 of funding to support the preparation of a masterplan for the site that will guide its development over the coming 30 years.

Thanet District Council

4.44 The District Council consulted on a number of specific changes to their Local Plan; most notably the allocation of residential development at Manston airport. The Council has raised a a number of cross-boundary issues as part of this public consultation relating to the allocation of housing at Manston airport and that evidence from DDC's SHMA has concluded that Dover District is best placed in a Shepway and Dover Housing Market Area (HMA) rather than a Thanet, Canterbury and Dover HMA, as identified in Thanet District Council's SHMA. It is envisaged that TDC will consult on their Local Plan early in early 2018, providing DDC with the opportunity to submit further representations.

London Plan

4.45 The Mayor of London has commenced a full review of the London Plan. A major cross-boundary issue is whether London can accommodate sufficient new housing to meet its objective needs. The Council needs to continue to be fully engaged as the preparation of the London Plan advances and to monitor progress in order to assess the implications of this for the preparation of the new District Local Plan.

5 Monitoring of Current Policies

5.1 This chapter looks at the use of policies in the Core Strategy (2010) and Land Allocations Local Plan (2015), including where decisions are appealed. It also examines the impact of permitted development rights which circumvent those policies.

5.1 Effectiveness of Development Management Policies

- **5.2** One way to assess the effectiveness of policies is to examine how often each policy is referred to as a 'reason for refusal' within decision notices sent to unsuccessful applicants for planning permission. If a policy can confidently be used to refuse a proposal knowing that it may be challenged by an appeal it indicates that it remains useful. However, it should be noted that some policies relate to very specific uses or individual sites these are unlikely to be used often, but that does not in itself mean that they are ineffective.
- 5.3 During the monitoring year 1,229 planning applications were determined Of these, 87% (or 1073 planning applications) were approved and 13% of applications (or 145 planning applications) were refused.
- 5.4 The planning application refusals over the monitoring period have been assessed to determine which development management policies have been the most influential and relevant in determining planning applications. Table 5.1 illustrates the most frequently used development management policies out of the total of planning refusals:

Table 5.1

Use of Core Strategy Policies in Planning Application Refusals				
Rank	Policy Reference	Description	Percentage of times used in refusals	
1	DM 15	Protection of the Countryside	4.5%	
2	DM 1	Settlement Boundaries	4.2%	
3	DM 16	Landscape Character	2.7%	
4	DM 11	Location of Development and Managing Travel Demand	2.3%	
5	CP 1	Settlement Hierarchy	1%	
6	CP 6	Infrastructure	0.5	
7	CP 7	Green Infrastructure Network	0.3%	

Use of	Core Strategy Po	licies in Planning Application Refus	als
Rank	Policy Reference	Description	Percentage of times used in refusals
	CO 5	Heritage Coast	0.3%
	CO 8	Protection of Hedgerow	0.3%
10	DM 2	Protection of Employment Land and Buildings	0.2%
	DM 3	Commercial Buildings in the Rural Area	0.2%
	DM 8	Replacement Dwellings in the Countryside	
	DM 9	Accommodation for Dependent Relatives	0.2%
	DM12	Road Hierarchy and Development	0.2%
	DM18	River Dour	0.2%
	DM 25	Open Space	0.2%
	TR4	A2 & A256 Safeguarding	0.2%
	LA23 (LALP)	Residential Development at Ash	0.2%
	LA25 (LALP)	Land to the north of the junction of Capel Street and Winehouse Lane Capel-le-Ferne	0.2%
	LA43 (LALP)	The Paddock, Townsend Farm Road, St Margarets at Cliffe	0.2%

- **5.5** It can be seen that the most commonly used policies cited in refusals relate to the protection of the countryside and the supply and location of housing. Historically, the Council has not had a five year deliverable supply of housing land. Which has encouraged the submission of planning applications for development in locations contrary to the Council's policies on housing supply.
- 5.6 In conjunction with this the NPPF is also increasingly cited by officers in reasons for refusal, with 85 refusals relying solely on the NPPF, rather than adopted policy. The most frequently cited paragraphs of the NPPF include:

Table 5.2

Use of	Use of the NPPF in Planning Application Refusals				
Rank	Paragraph from NPPF ⁽¹⁾	Description	Percentage of times paragraph cited in refusals		
1	17	Core Planning Principles	11.3%		
2	56	Good design is a key aspect of sustainable development, is indivisible from good planning	10.5%		
3	64	Permission should be refused for development of poor design	10%		
4	58	Local and neighbourhood plans should develop robust and comprehensive policies that set out the quality of development	6%		
5	57	It is important to plan positively for the achievement of high quality and inclusive design for all development	5%		

- For information on the NPPF or to read the paragraphs in full please click on the following link; https://www.gov.uk/government/uploads/system/uploads/attachment_data/file/6077/2116950.pdf
- 5.7 Table 5.2 demonstrates that the NPPF is being frequently used in policy refusals. The most frequently cited paragraph of the NPPF (para 17) relates to the 12 Core Planning Principles and contains overarching principles to be applied to all planning applications. Further to this, paragraphs 56, 57, 58 & 64 in the NPPF all relate to design. As the Core Strategy (2010) does not have any design-led policies, it is to be anticipated that the NPPF is being used prevalently in this way.
- **5.8** Overall, it can be considered that the Council's policies are being used effectively to refuse inappropriate development in the District. It is clear that the most used policies in the Development Plan relate to the protection of the countryside and the supply of housing, which is not surprising considering the previous lack of a 5 year supply of deliverable land. Moving forward the Council has a five year supply of housing (5YHLS) during the monitoring period and the effect of this on planning application refusals will be monitored.
- 5.9 The frequency of use of other Development Plan policies is small, with officers instead relying on the NPPF in decision taking. Here, it can be noted that the NPPF is being extensively used when dealing with design aspects of applications and in the absence of any local design policies this is not surprising. The use of these principles seems to be successful and effective in determining planning applications, however it is recommended that consideration be given to creating some local distinctive design policies as part of the local plan review. Some locally distinctive design policies may well prove to be influential on the Council's success in planning appeals. See table 5.3 for most cited policies in planning appeals.

5.2 Number of Decisions Allowed on Appeal

- **5.10** The extent to which Inspectors cite the Council's Development Plan policies is another indicator of the effectiveness of policies, as well as the extent to which the Council's decisions are rigorous and can be trusted.
- **5.11** During the 2016/17 monitoring year 43 of the Council's decisions were appealed, which marks a 39% increase from the previous monitoring year.

Table 5.3

	2015/2016		2016/2017	
Decision	No of Decisions	Percentage	No of Decisions	Percentage
Allowed	4	13%	17	40%
Dismissed	27	87%	26	60%
Total	31	100%	43	100%

- 5.12 The Council's success at appeal has declined during the monitoring year and is significantly over the 15% annual target. However, there is no obvious pattern for this. Previous performance prior to 2016/17 met national targets. An independent report has similarly found no obvious reason for this trend. It should be noted that the reasons for allowing appeals during 2016/17 concerned specific detailed matter (e.g. impact on amenities etc) rather than policies regarding matters of principle.
- 5.13 In 2018 the Government intends to use appeal decisions as an indicator to determine whether an authority will be designated as poor performing. This will take effect from 2018 but will be based on analysis of decisions taken between April 2015 and March 2017. The indicator is no more than 10% of total decisions taken during that period (not appeals lodged) being overturned on Appeal. Table 5.4 illustrates what the Council's performance will look like against this performance indicator:

Table 5.4

Monitoring Year	Total Number of Planning Decisions	Number of Decisions overturned on Appeal	Percentage of Total Decisions
2015/2016	1015	4	0.39%
2016/2017	1226	17	1.38%

5.14 Table 5.5 shows which policies or paragraphs of the NPPF were the most commonly cited in the appeals that were allowed by the Planning Inspector during the monitoring year:

Table 5.5

Rank	Percentage of use	Policy/NPPF	Description
1	78%	Various paragraphs of the NPPF	Relating to core planning principles, design and quality of development, protection of heritage assets and conservation of landscape & scenic beauty.
2	4.5%	DM 15	Protection of the Countryside
3	3%	DM 1	Settlement Boundaries
4	1.5%	DM 13	Parking Provision
	1.5%	DM 24	Retention of Rural Shops and Pubs
	1.5%	GPDO	General Permitted Development (England) Order 2015
	1.5%	Kent Design Guide	Kent Design Guide
	1.5%	LB & CA Act 1990	(Listed Building and Conservation Area) Act 1990
9	0.75%	DM 4	Re-use or Conversion of Rural Buildings
	0.75%	DM 5	Provision of Affordable Housing
	0.75%	DM 12	Road Hierarchy and Development
	0.75%	DM 16	Landscape Character
	0.75%	DM 22	Shopping Frontages
	0.75%	CP 1	Settlement Hierarchy
	0.75%	CO5	Heritage Coast
	0.75%	LA 24	Land to the south of New Dover Road, between Capel Court Caravan Park and Helena Road, Capel-le-Ferne
	0.75%	Kent Downs AONB Management Plan	Kent Downs Area of Outstanding Natural Beauty Management Plan 2014 - 2019

5.15 The paragraphs in the NPPF relating to planning principles and design are the most commonly referred to by Inspectors in determining appeal cases. As the Council does not have adopted policies relating to design in their adopted Development Plan, this perhaps is to be expected.

5.3 Changes to Permitted Development Rights

- **5.16** Permitted Development Rights allow people to carry out certain types of work without needing to apply for planning permission. They were originally intended to remove the need for local authorities to deal with small and non-contentious schemes such as fences and porches, but are increasingly being used by the government to allow more significant construction and changes of use. This means that some types of development which would potentially be contrary to existing policies in the Development Plan are now nevertheless able to take place, with only minimal involvement of the Council.
- **5.17** It is important to monitor changes under Permitted Development Rights so it can be seen what effect they are having on policy objectives highlighted in the Council's Development Plan.
- 5.18 During the monitoring year the Council recorded 50 notifications under Permitted Development Rights. Out of the notifications received prior approval was refused for 13 of the notifications as they did not fall within the criteria allowed for permitted development as laid out in the General Permitted Development (England) Order 2015 (GPDO).
- 5.19 In 2013 the government introduced a number of temporary permitted development rights in an attempt to boost the economy. Three of these are particularly relevant to the District and their impacts are explored below.
- 5.20 The first is the temporary right to convert offices to a residential use. Since the right was introduced a loss of 1,232 sq m of B1a floorspace has been granted through prior approvals. Although no loss of office floorspace has been granted this monitoring year as illustrated in Table 5.5. This right has significant implications for the District's supply of employment land whilst it was originally set to expire in 2016, the government has now announced that the right will be made permanent. Continued impacts on employment land are therefore a serious concern and ongoing monitoring will be required to assess the long term impacts that this may have on the District's employment aspirations.

Table 5.6

	Office to Residential Permitted Development 2013-2016				
Year	Total Number of Prior Approvals Received	Total Number of Prior Approvals Refused	Loss in B1a Floorspace sq m	Gain in Residential Units	
2013/14	1	0	140	1	
2014/15	2	0	229	3	
2015/16	5	0	863	6	
2016/17	3	3	0	0	
Total	11	3	1232	10	

5.21 The second is the temporary right to convert agricultural buildings to a residential use. There has been a loss of 5,737 sq m of agricultural floorspace which has been permitted through prior approvals as illustrated in Table 5.6 It can also be seen that over the last monitoring year 23 residential units have been gained through permitted development rights this is the largest number since the right was introduced. Whilst it was originally set to expire in 2016, the government has now announced that this will be made permanent. Given this, it will be important to continue to monitor the changes occurring in our rural settlements to assess any long term effects.

Table 5.7

	Agricultural to Residential Permitted Development 2013-2016				
Year	Total Number of Prior Approvals Received	Total Number of Prior Approvals Refused	Loss in Agricultural Floorspace Sq m	Residential Units gained	
2013/14	0	0	0	0	
2014/15	9	5	1,168	5	
2015/16	10	8	375	2	
2016/17	23	8	4,194	23	
Total	42	21	5,737	30	

5.22 The third is the temporary right to convert retail to a residential use. Since the right was introduced a loss of 111 sq m retail floorspace has been permitted through prior approvals as illustrated in Table 5.7. Over this monitoring year a loss of 74 sq m of retail floorspace was permitted across two sites neither of which were

located in the primary or secondary shopping frontages. Whilst this was originally set to expire in 2016, the government has now announced that it will be made permanent. It can be seen that since this right was introduced only a modest amount of retail space has been lost in the District under Permitted Development rights. However, it is important to continue to monitor any losses to assess the changes to retail floorspace.

Table 5.8

	Retail to Residential Permitted Development 2013-2016				
Year	Total Number of Prior Approvals Received	Total Number of Prior Approvals Refused	Loss in Retail Floorspace Sq m	Gain in Residential Units	
2013/14	0	0	0	0	
2014/15	0	0	0	0	
2015/16	1	0	37	1	
2016/17	3	1	74	2	
Total	4	1	111	3	

- **5.23** Other temporary rights exist under Permitted Development to allow the conversion of storage or distribution floorspace (Use Class B8) to a residential use. The Council received 1 notification under this class of the GPDO but prior approval was refused.
- **5.24** Finally, with effect from the 1/10/2017 there will be a temporary right to convert light industrial floorspace to residential use until 30/09/2020.
- 5.25 The Council will continue to monitor recorded notifications received under Permitted Development Rights. To assess the effect these rights may be having on the Council's policy objectives and aspirations and report findings in the AMR. For further details on Permitted Development Rights can be accessed via the following link: Permitted Development Rights

6 Retail, Services and Facilities

6.1 This chapter looks at the health of the District's centres, including the amount of new retail, service and facility floorspace built during the year.

6.1 Health of the District's Centres

- **6.2** The District contains two urban areas (Dover and Deal), a market town (Sandwich) and a great variety of villages. Policy CP1 of the Core Strategy sets out the settlement hierarchy for the District. The settlement hierarchy has been developed to set out the general role of individual settlements. The settlement hierarchy is as follows:
- Dover Secondary Regional Centre
- Deal District Centre
- Sandwich Rural Service Centre
- Aylesham Proposed Rural Service Centre
- Local Centre Ash, Capel-le-Ferne, Eastry, Shepherdswell & Wingham
- Village Alkham, East Langdon, East Studdal, Elvington, Eythorne, Goodnestone, Kingsdown, Great Mongeham, Lydden, Nonington, Preston, Ringwould, Ripple, St Margaret's, Staple, West Hougham, Woodnesborough, Worth
- **6.3** To assess the health of Dover, Deal and Sandwich town centres officers have surveyed the primary and secondary retail frontages in these towns to identify the number of vacant shop units. The findings of this survey have been compared to previous years monitoring and the results are presented in Figure 6.1

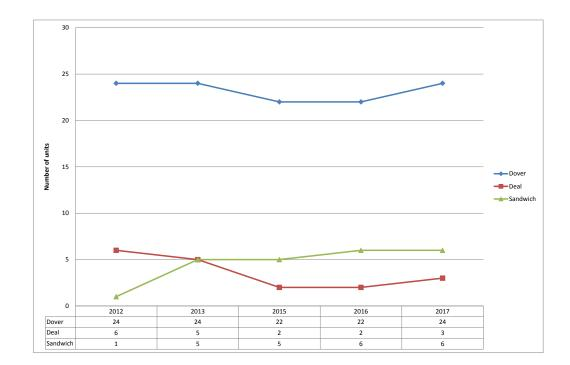
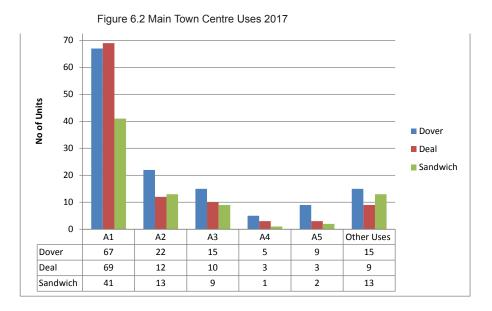


Figure 6.1 The number of vacant units in the primary and secondary shopping frontages in Dover, Deal and Sandwich

- 6.4 Figure 6.1 shows that in 2017 Dover has 24 vacant units in the primary and secondary shopping frontages (15.28%), Deal has 3 vacant units (2.83%) and Sandwich has 6 vacant units (7.00%). Over the last monitoring year vacancy rates in Dover have increased slightly by 2 units and are now back to the rate seen in 2012/13. The vacancy rate in Dover is above the national average of 11.1%. Clearly the vacancy rates in Dover is of key concern and needs to be very closely monitored in relation to the opening of the St James's development and how the Local Plan can be used to support the existing town centre.
- 6.5 The vacancy rate has increased slightly in Deal over the monitoring year although this centre still has the lowest overall percentage. Sandwich has seen some losses in the secondary shopping frontages although this has been offset by some gains and therefore the overall number of vacant units remains unchanged from last year.
- 6.6 Core Strategy Policy DM 22 concerns the protection of shopping frontages in Dover, Deal and Sandwich. This policy prescribes that within ground floor premises in the primary retail frontages of Dover and Deal town centres permission will only be given for A1 (Shops), A3 (Restaurants and Cafés) and A4 (Drinking Establishments), and within the ground floor premises in the secondary retail frontages of Dover, Deal and Sandwich town centres permission will only be given for A1 (Shops), A2 (Financial and Professional Services), A3 (Restaurants and Cafés), A4 (Drinking Establishments) and A5 (Hot Food Takeaways).

6.7 Figure 6.2 provides a breakdown of the different use classes in the primary and secondary retail frontages in Dover, Deal and Sandwich.



- 6.8 Over the monitoring year both Dover and Deal have seen a decline in the number of shops (A1 use class) from their shopping frontages with some of these units being converted to other A class uses for example; restaurants and cafes, public houses and wine bars and hot food takeaways. Sandwich and Deal have seen a reduction in the number of financial and professional services from the shopping frontages.
- 6.9 Figure 6.2 illustrates that the main town centre uses in Dover and Deal are A1, A2 and A3 use classes which accords with the Council's adopted policy. Sandwich's main town centre uses are A1 and A2 and 'other uses'. It is evident that other use classes (including B1, C1, C2, C3, D1, D2 and Sui Generis) are present within the town centres. This could be due to changes in retail floorspace through permitted development rights. It is also possible that other uses classes could have pre-existed policy DM 22. Any future changes will continue to be monitored to assess any long term trends which may effect the District's town centres.
- **6.10** To assess the health of the local and village centres in the District, officers have carried out a review of the services and facilities provided in these settlements to document whether any changes have occurred over the monitoring period. This has shown that one village hall has been gained in Westmarsh.
- **6.11** It is important that local and village centres maintain their range of facilities to ensure their vitality and viability and therefore keep their position in the Hierarchy. Officers will however continue to monitor this in the AMR.
- **6.12** The full results of the survey are presented in Appendix 2 Settlement Hierarchy.

6.2 Changes in Retail Floorspace

- 6.13 This section covers changes in the amount of floorspace during the monitoring year in each of the five retail use classes A1 (Shops), A2 (Financial and Professional Services), A3 (Restaurants and Cafés), A4 (Drinking Establishments) and A5 (Hot Food Takeaways).
- **6.14** Over the monitoring period 2,299 sq m (net figure) of retail floorspace (split across A1, A2, A3, A4 & A5 use classes) was permitted in the District. Table 6.1 illustrates changes in retail floorspace across the District over the monitoring period.

Table 6.1

Retail Floo	Retail Floorspace Granted 2016 - 2017						
Location	Floorspace Change (sqm)	A1	A2	A3	A4	A5	Total
Dover	Gross Gains	2960	0	99	150	106	3315
	Gross Losses	-240	-281	-306	-38	0	-865
	Net	2720	-281	-207	112	106	2450
Deal	Gross Gains	468	0	185	0	0	653
	Gross Losses	-622	0	-30	0	0	-652
	Net	-154	0	155	0	0	1
Sandwich	Gross Gains	0	0	245	0	0	245
	Gross Losses	-85	0	0	0	0	-85
	Net	-85	0	245	0	0	160
Rest of	Gross Gains	68	0	92	7	43	210
District	Gross Losses	-60	0	0	-462	0	-522
	Net	8	0	92	-455	43	-312
District	Gross Gains	3496	0	621	157	149	4423
Totals	Gross Losses	-1007	-281	-336	-500	0	-2124
	Net	2489	-281	285	-343	149	2299

- 6.15 Table 6.1 shows that across the District there have been net gains in A1, A3 and A5 and net losses in A2 and A4. This follows the trend reported in last year's AMR. The most notable gain in retail floorspace over the monitoring period can however be attributed to the application for a Lidl foodstore at Whitfield for 2,760 sqm of A1 retail floorspace.
- **6.16** Another important factor when looking at changes in retail floorspace is to consider what is being delivered. Table 6.2 provides a District wide picture of how much retail floorspace has been completed, is under construction or remains not started during our monitoring period.

Table 6.2

Retail Floorspace Delivered 2016 - 2017					
Retail Use Class	Floorspace completed (net sq m)	Floorspace under construction (net sq m)	Floorspace not started (net sq m)		
A1	-372	10233	7573		
A2	-52	-90	172		
A3	329	2249	531		
A4	-752	157	-13		
A5	132	0	132		
Total	-715	12549	8395		

- **6.17** Over the monitoring period a total of 715 sqm of retail floorspace (across all use classes) was lost in the District, this is a net figure taking into account gains and losses. This can largely be attributed to the loss of the Snowdown Working Mens Club, Snowdown and the Hope Inn Public House, St Margarets at Cliffe.
- 6.18 More positively however 12,549 sqm of retail floorspace is currently under construction in the District, with progress being made with the St James's in Dover town centre and the Lidl foodstore in Whitfield. In addition to this, there is 8,395 sqm of retail floorspace not started (with permission), which is around half the amount of retail floorspace to be delivered in unimplemented planning permissions than was reported last year. This is extremely positive and clearly shows that investment is happening in the District.

6.3 Changes in Community Floorspace

- **6.19** Over the monitoring period 895 sq m of community floorspace (use class D1) was granted planning permission in the District. This is a cumulative figure from a number of applications at the Battle of Britain Memorial, Capel-le-Ferne, The Old Harbour Station, Dover, Land to the west of Albert Road, Deal and White Cliffs Business Park, Dover.
- **6.20** Table 6.3 shows the gross gains and gross losses in community floorspace broken down by area: Dover (including urban area), Deal (including urban area), Sandwich and the rest of the District.

Table 6.3

Community Floorspace (D1) granted 2016 - 2017					
Area	Gross gain sq m	Gross loss sq m	Net difference sq m		
Dover	580	0	580		
Deal	280	0	280		
Sandwich	0	0	0		
Rest of the District	38	-3	35		
Total	898	-3	895		

6.21 In addition to this, 3,477 sq m of D1 floorspace was completed in the District over the monitoring period (which can be largely attributed to the development of the Maritime Training Academy at Whitfield) a further 35 sq m of floorspace was under construction and 7,588 sq m of community floorspace remains not started with planning permission. The not started figure is made up of applications from the urban expansion of Whitfield (outline application), a doctors surgery at Sandwich (part of a foodstore development), United Reform Church, Dover and Channel House, Dover.

6.4 Changes in Leisure Floorspace

- **6.22** Over the monitoring period a total of 447 sqm of leisure floorspace (use class D2) was lost in the District through the grant of planning permission this is a net figure taking into account gross gains and losses.
- **6.23** Table 6.4 shows the amount of leisure floorspace permitted in the District over the monitoring period, broken down by settlement.

Table 6.4

Leisure Floorspace (D2) granted 2016- 2017			
Area	Gross gain sq m	Gross loss sq m	Net difference sq m
Dover	150	-361	-211
Deal	0	-96	-96
Sandwich	55	0	55
Rest of the District	0	-195	-195
Total	205	-652	-447

- **6.24** In addition to this, 108 sq m of leisure floorspace (use class D2) has been completed in the District, over the monitoring period; 6,695 sq m is under construction and 1915 sq m remained not started (with permission). The large amount of leisure floorspace currently under construction can be attributed to the development of a new visitor centre and mining museum at Betteshanger Country Park and the cinema at St James's Dover.
- **6.25** The Council has granted planning permission for a new leisure centre at Whitfield, Dover, Gross Internal Floor Area 5,712 sq m (outside of the monitoring period).

Housing

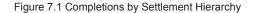
seven Housing

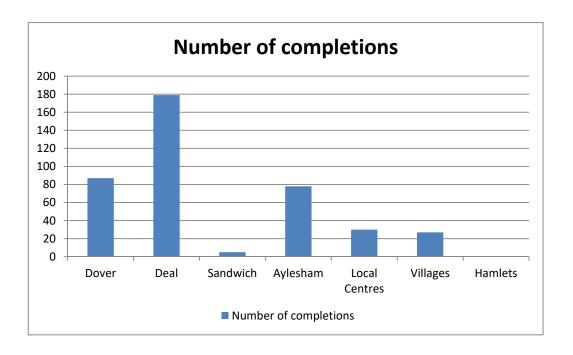
7 Housing

7.1 This chapter sets out the Council's progress with delivering new houses in the District; looking at affordable housing provision; Gypsy & Traveller accommodation; and future housing land supply.

7.1 Delivery of New Homes

- 7.2 The number of net housing completions across the District for this AMR reporting period is 406 dwellings.
- **7.3** There are 4, 196 units which currently have planning permission however have not started and 387 units which have planning permission and are under construction in the District, which should help to maintain the rate of housing completions in the District over the coming years.
- 7.4 Figure 7.1 below shows the number of completions by settlement:

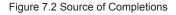


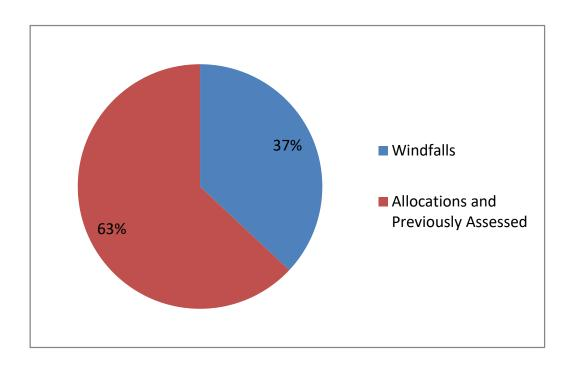


7.5 This illustrates that the most development over the monitoring period has taken place in Deal (179 units), Dover (87 units), Aylesham (78 units), and 62 units coming forward from the other settlements across the district.

seven Housing

- 7.6 The Settlement Hierarchy (Policy CP1) states that the major focus for development in the District should be in Dover, given its classification as a Secondary Regional Centre. However, during the monitoring period the level of completions in Dover fell significantly below those in Deal. This is primarily due to housing allocations being taken forward at a greater pace than those in Dover as a result of infrastructure and viability constraints. Completions in Sandwich (5 units) were below the other Rural Service Centre (Aylesham) which is not reflective of the adopted Settlement Hierarchy (Policy CP1). The majority of completions in the 'villages' were due to development in Preston (former Salvatori site). Officers will continue to monitor the trends experienced during this monitoring period, and will look at ways of unlocking sites to stimulate house building that is reflective of the Settlement Hierarchy.
- 7.7 Figure 7.2 demonstrates the source of housing completions over the monitoring period. A total 63% of completions were from the Council's housing allocations, whereas, 37% were from windfall sites. (12) Whilst it is encouraging that the Council's housing allocations are starting to come forward, a significant amount of development in the District over the monitoring period is windfall, and is therefore not plan-led development. This highlights that the adopted Development Plan is not working effectively in delivering housing across the district and that the housing market instead is determining what is built and where.





seven Housing

- **7.8** On a site-by-site basis the most significant completions over the monitoring year were:
- Whitfield Urban Expansion (Phase 1A Abbey Homes) 26 units completed and application built out;
- Whitfield Urban Expansion (Phase 1 & 1a Phillip Jeans) 17 units completed;
- Aylesham Village Expansion 70 units completed;
- Sholden New Fields (land NE Sandwich Rd and NW Sholden New Rd) 17 units completed and application built out; and
- Sholden (land between Deal and Sholden, Church Lane (now known as Timperley Place)) - 112 units completed.
- **7.9** Of the total gross completions during the monitoring period, 276 dwellings and 144 dwellings were delivered on greenfield land and brownfield land respectively; reflecting that the Council's housing allocations are now starting to be delivered, which are primarily based in greenfield locations.
- **7.10** Of the dwellings granted permission, 775 were houses, 196 flats, 28 bungalows and 7 maisonettes. Figure 7.3 shows the breakdown of units granted planning permission over the monitoring period by numbers of bedrooms. The Core Strategy (2010) sets out the preferred housing mix for new developments coming forward in the district. This states that: 15% should be 1 bed homes; 35% should be 2 bed homes; 40% should be 3 bed homes; 10% should be 4 bed homes. Overall, a higher proportion of 3-bed homes were delivered during 2016/17 which is reflective of Policy CP4. Given this, it is clear that the number of 1 bed homes coming forward is significantly below the Council's Policy CP4. Additionally, the number of 2 bed homes coming forward is below Policy CP4. However, the number of 3 bed homes coming forward is close to the policy target and the number of 4 bed homes coming forward is significantly over the Policy mix. This follows a similar trend from the monitoring period 2015-2016.

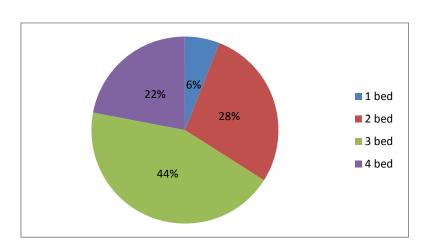


Figure 7.3 Housing Mix

Delivery of Housing Allocations

- **7.11** The Council adopted the Land Allocations Local Plan in January 2015. The Land Allocations Local Plan allocates a number of sites across the District for housing development. The Council is now working with developers to bring these sites forward.
- 7.12 Appendix 3 sets out progress with delivering the Council's housing allocations. The Land Allocations Local Plan (2015) allocates sites to deliver approximately 10,273 homes across the District. To date, 4,211 of these homes have been granted planning permission (221 within the monitoring period) and 1,023 of these homes have been completed (248 within the monitoring period). The total housing allocations granted planning permission is lower than what was granted during 2015/16 where two large planning permissions were granted for; Phase 1 Whitfield with over a 1,000 units and Discovery Park, Sandwich with 500 units which bolstered this figure.
- **7.13** Whilst it is evident that the Council's housing allocations are now starting to be brought forward, with 40.5% of the homes allocated on sites in the Land Allocations Local Plan (2015) now granted permission, completions are still behind schedule, with only 9.8% of the homes allocated on sites in the Land Allocations Local Plan (2015) now built.
- **7.14** To date, the majority of housing development on the Council's allocated sites has taken place in Deal/Sholden and Aylesham. Housing completions in Whitfield, Dover (which is where the majority of growth is planned in accordance with Policy CP3) are significantly behind the milestones in the adopted Core Strategy (2010), with only 91 units delivered on site so far. The application submitted for Phase 2 of the Whitfield Urban Expansion, comprising 1,190 dwellings, however has yet to be determined.

7.15 Furthermore, the Department needs to be more proactive in encouraging developers that have land allocated for development to come forward and use its pre-application advice service.

Self Build Register

- 7.16 The Self-Build and Custom Housebuilding Act 2015 requires relevant authorities, including District Councils, to keep a register of individuals and associations of individuals who are seeking to acquire serviced plots of land for self-build and custom housebuilding. The definition and operation of the register was prescribed by The Self-Build and Custom Housebuilding (Register) Regulations 2016 however superseded by the Self-Build and Custom Housebuilding Regulations 2016 from 1st October 2016. The Act 2015 requires that prescribed authorities must have regard to each register that relates to its area when carrying out its functions in relation to planning, housing, the disposal of any land of the authority and regeneration.
- **7.17** The Council's self build register went online at the start of April 2016. Since the last monitoring period, a further 23 people have registered their interest in acquiring a self build plot in the district. Therefore, to date a total 79 people (77 individuals and 2 associations) have registered their interest.
- **7.18** As it stands, such entries have identified Deal as the most preferred location for a self-build site, followed by Sandwich, St. Margaret's at Cliffe, Whitfield and Walmer. Additionally, 3 to 4 bedroom detached houses are the property type most commonly sought to be built. The majority of those who registered have expressed that they would like to start a self-build project in the next 1 to 2 years.
- **7.19** Given that both the Core Strategy (2010) and Land Allocations Local Plan (2015) predate the need for a self-build register the Council does not currently have a policy on the delivery of self build plots, and therefore to date, no land has been allocated for this purpose. Owing to the fact that self build can be another way of accelerating the rate of house building it will be important consider the demand for self-build and custom housebuilding set out in the register as the preparation of the new District Local Plan advances.

Brownfield Register

7.20 The Housing and Planning Act 2016 makes provision for LPAs to prepare, maintain and publish a register of brownfield land. The register should identify previously developed sites in the district that the Council has assessed as being suitable for housing. The register should comprise a standard set of information, prescribed by the Government, that will be kept up-to-date, and made publicly available, to help provide certainty for developers and communities and encourage investment in local areas. The registers will then be used to monitor the Government's commitment to the delivery of brownfield sites.

- **7.21** To date, there are 42 sites listed on the brownfield register. The brownfield register will be updated annually and the results will be presented in the AMR.
- **7.22** LPAs are required by Regulation 3 of the Town and Country Planning (Brownfield Land Register) Regulations 2017 to prepare, maintain and publish registers. Specifically, by 31st December 2017 the Council is required to enter brownfield sites in Part 1 of the register and those sites listed in Part 1 that have been granted permission in principle on Part 2.
- **7.23** Further information on this will be collated during the next monitoring period (2017/18) and published in the next AMR.

7.2 Five Year Housing Land Supply

- **7.24** The NPPF (2012) requires LPAs to identify and update annually the supply of specific deliverable sites sufficient to provide five years' worth of housing against their housing requirements. The relevant five-year period is currently 2017 to 2022.
- **7.25** The 5 year Housing Land Supply (5Y HLS) calculation is simply a comparison between the anticipated supply of new homes against the number of new homes that are required to be built across the Dover District over a 5 year period. For the purpose of this report, a 5Y HLS is expressed as the number of years' worth of supply.

7.2.1 Background

- **7.26** The adopted Core Strategy (2010) sets out a housing target of delivering 10,100 new homes over the plan period from 2006 to 2026. This figure is derived from the revoked Regional Spatial Strategy (RSS) for the South East (2009) and is therefore not NPPF (2012) compliant.
- **7.27** The Council has recently updated the SHMA (2017) for the District, which has identified an Objectively Assessed Need (OAN) for housing for the District of 529 dwellings per annum (dpa).

Adopted Policy

- **7.28** In determining the Core Strategy housing target the Council considered the following four possible options for housing growth set out in the Council's January 2009 submission document:
- Low growth 6,100 homes based on a continuation of trends and the original provision in the draft Regional Spatial Strategy.
- *Medium low growth* 8,100 homes which became a level recommended in the Panel Report to Government Medium.
- Medium high growth 10,000 homes which is reflected in the minimum requirement set out in the Government's proposed changes to the RSS.
- High growth 14,000 homes based around the recommendations of the Dover Regeneration Strategy.

- 7.29 The Council supported the 'high growth' option and the independent Inspector's report on the Core Strategy dated 21st January 2010 supported the Council's position confirming its compliance with the Council's policy for economic growth.
- 7.30 The NPPF is clear that local authorities should plan to meet their 'full, objectively assessed needs' (OAN) for market and affordable housing (paragraph 47). The Core Strategy (2010) housing target was selected to encourage and facilitate economic growth in Dover. Therefore, the Core Strategy (2010) started with the policy requirement rather than an OAN figure.
- 7.31 This position is considered as what Hickinbottom J called at p53 of <u>Gallagher Homes Ltd v Solihull MBC [2015] J.P.L. 713.</u> (in the High Court) a "bottom up" approach. In consequence, the Core Strategy figure does not comply with the NPPF's objective to meet OAN and as a result cannot be used as a proxy for a full OAN figure in development management decisions (<u>Hunston Properties Ltd v SoSCLG [2014] J.P.L. 599</u>); nor is it a proper basis for a new development plan process (<u>Gallagher Homes Ltd v Solihull MBC [2015] J.P.L. 713).</u>

Which Figure is the Proper Starting Point

- 7.32 The Core Strategy (2010) housing requirement is in an adopted Development Plan document which successfully passed through the examination process. Whilst the PPG suggests that this figure should be given "considerable weight", (13) the housing target was adopted prior to the introduction of the NPPF (2012), does not seek the meet the District's OAN as it is a 'policy-on' figure and in turn does not adequately reflect the Council's needs identified in the SHMA (2017) and is out-of-date.
- 7.33 In contrast, the SHMA (2017) represents a NPPF (2012) compliant assessment of the Council's OAN for housing. Therefore, the SHMA (2017) figure is considered to be the only and most appropriate figure for the Council to use when preparing 5Y HLS as part of the development of its new Local Plan.

Implications of using the OAN for the 5YHLS calculation

- 7.34 The reasoning behind using the OAN figure for calculating the Council's 5Y HLS was detailed in paragraphs 7.25 to 7.33 in the Council's AMR 2015/16.
- **7.35** Using the OAN figure of 529 dpa, as identified in the SHMA (2017) DDC is able to determine whether the District has 5 years' worth of supply for housing. As part of the calculation, the Council has used 2014 as a base date of the project to reflect the assessment period (2014-2037) set out in the SHMA (2017). Therefore, it should be noted that the housing backlog based on historic under delivery between 2006 and 2014 has been removed from the calculation. This approach was endorsed in <u>Zurich Assurance Ltd v Winchester City Council</u> (2014) EWHC 758 (Admin) see Sales J at §94.

7.36 The Council's 5Y HLS calculation is detailed in table 7.1 below.

7.2.2 The Calculation

7.37 Table 7.1 sets out an overview of the methodology applied to determine whether the Council has a 5Y HLS.

Table 7.1 5 Year Housing Land Supply

A. Housing target for 5 year period	529 dpa x 5 = 2,645 dwellings
(2017 - 2022)	
B. Housing delivery since the 2014 base date (housing requirement to date (1,587) minus housing completions to date 1,476 dwellings)	111 (difference between the requirement and completions to date)
C. Total housing requirement	2,645 + 111 = 2,756 dwellings
(A + B)	
D. Plus the required buffer	2,756 + 5% = 2893.8 dwellings
E. Housing land supply	3,255 dwellings
(inc. extant planning permissions UC + NS, resolution to grant, site allocations (CS,LALP,WNP), future windfall allowance)	
F. 5 year Housing Land Supply	3,255 / 2,893.8 = 1.13
	1.13 x 5 = 5.65
Total	5.65 years of supply

7.38 The above calculation shows that the Council has a housing land supply of **5.65 years**, meaning that for the purposes of decision making the Council can demonstrate a 5Y HLS.

7.2.3 Key Components of the 5 Year Housing Land Supply

7.39 For housing sites to comprise part of the 5Y HLS there must be a realistic prospect that housing will be delivered on the site within the next 5 years (2017-2022). In addition to sites with planning permission, sites from other sources, including existing Core Strategy and Housing Land Allocations, and potential future windfall completions can also be considered where this is supported by evidence.

The NPPF explains that:

<u>"Sites with planning permission should be considered deliverable</u> until permission expires, <u>unless there is clear evidence</u> that schemes will not be implemented within five years, for example they will not be viable, there is no longer a demand for the type of units or sites have long term phasing plans."

The Planning Practice Guidance further explains that:

"Deliverable sites for housing could include those that are allocated for housing in the development plan and sites with planning permission (outline or full that have not been implemented) unless there is clear evidence that schemes will not be implemented within 5 years.

However, planning permission or allocation in a development plan is not a prerequisite for a site being deliverable in terms of the 5-year supply. Local planning authorities will need to provide robust, up to date evidence to support the deliverability of sites, ensuring that their judgements on deliverability are clearly and transparently set out. If there are no significant constraints (eg infrastructure) to overcome such as infrastructure sites not allocated within a development plan or without planning permission can be considered capable of being delivered within a 5-year timeframe.

7.40 Given this, LPAs are required to determine whether a site can reasonably be considered as 'deliverable' in the context of the NPPF for 5Y HLS purposes. This is explored in more detail below:

A. Housing target for 5 year period (2017-2022)

Objectively Assessed Need

- **7.41** As set out in the previous AMR 15/16, the housing requirement identified in the adopted Core Strategy (2010) is not NPPF compliant and is therefore considered out of date for the purposes of calculating the Council's 5Y HLS. In contrast, the SHMA (2017) represents a NPPF compliant assessment in determining the OAN for housing for the Dover District and is in turn considered appropriate to use as a starting point for the above calculation.
- 7.42 The SHMA (2017) identifies an OAN for housing for the district of 529 dpa over a period from 2014 to 2037. Over a 5 year period (2017-2022) this equates to a need for **2,645 new homes.**

B. Housing requirement since 2014 base date

- 7.43 To use the OAN figure of 529 dpa as the starting point for the above 5Y HLS calculation and to be consistent with the study period of 2014-2037, the Council has removed historic under delivery between 2006-2014 from the calculation. The historic under delivery of housing against previous requirements has been assessed following advice in the PPG and factored into the calculation for the OAN through the market signals uplift and there is therefore no need to specifically make an allowance for this in the 5Y HLS calculation. Given this, the base date applied to the above calculation was reset to 2014 to align with the Council's updated SHMA (2017).
- **7.44** In light of this, the Council has used a base date of 2014 as the start of the calculation period. Since 2014 a total of **1,476 dwellings** were completed compared to the required 1,587 dwellings between 2014 and 2017.
- **7.45** The breakdown of housing completions by year since 2014 is shown in the table below:

Table 7.2 Housing	Completions	hatwaan 2014	and 2017	(dwallinge)
Table 1.2 Housing	Completions	DCLWCCII ZU IT	anu 2011	(uwciiiiiqa)

Year	Net Completions	OAN	Supply of Housing
2014/15	344	529	-185
2015/16	726	529	197
2016/17	406	529	-123
Total	1,476	1,587	-111

7.46 Table 7.2 portrays that since 2014 there have been a total 1,476 completions. This equates to a cumulative under delivery of **111 dwellings** against the OAN requirements between 2014 and 2017 of 1,587 dwellings (529 x 3 years).

C. Total 5 year housing requirement

7.47 In order to determine the total number of dwellings required for the 5Y HLS period (2017-2022), the Council has added the under delivery for this monitoring period to the OAN requirement for the 5 year period (2017-2022); creating a total 5 year housing requirement of **2,756 dwellings**. Therefore, the Council is required to demonstrate the availability to deliver 2,756 dwellings for over the next 5 years.

D. Buffer Requirement

7.48 Paragraph 47 of the NPPF (2012) requires that either a 5% or 20% buffer is added to the 5 year supply to ensure choice and competition in the housing market, depending on whether or not local authorities have a record of persistent under delivery. In this case a 5% buffer has been applied. The Inspector's findings on the Council's adopted Land Allocations Local Plan (2015) considered that whilst there

had been a considerable slowdown in the rate of house building in the District due to the economic downturn, evidence did not indicate a persistent under delivery of housing when economic conditions have been favourable. Furthermore, this view has been reinforced by the level of housing delivery since 2014/15 which, although subject to fluctuations, is close to the requirement on average.

- 7.49 It is considered more relevant to focus on delivery performance since 2014 as the Land and Allocations Local Plan (2015) was in advanced stages of bringing forward the hitherto missing elements of supply and it aligns with the base date of an NPPF compliant SHMA that has identified an appropriate OAN. Consequently, it is not considered that a buffer of 20% is justified during this monitoring period.
- **7.50** Therefore, applying a 5% buffer to the total housing requirement of 2,756 equates to a total **2,893.8 dwellings**.

E. Housing Land Supply

7.51 The housing land supply figure is comprised of the following factors: extant planning permissions, extant site allocations set out in the Core Strategy (2010) and Land Allocations Local Plan (2015), resolutions to grant and the Council's windfall allowance. Over the next 5 years (2017-2022) it is anticipated that a total **3,255 dwellings** will come forward. Detail of the Council's housing land supply availability during the 5Y HLS period is set out below:

Extant planning permissions

- **7.52** Extant planning permissions include development that has planning permission that is either under construction or has not started. In total, there are 387 dwellings in the District that are under construction during this monitoring period. All extant planning permissions have been considered to be deliverable during the 5 year period and therefore a total **387 dwellings** has been applied to the calculation.
- **7.53** As of this monitoring period (2016/17), there are a total 4,196 dwellings (gross figure) across the District that have planning permission but have yet to be started. However, of this only **1,775 dwellings** are considered to be deliverable during the 5 year period (net of any dwelling losses associated with permissions 45 units) and have therefore been applied to the associated calculation, this is shown and explained in the tables accompanying the AMR.
- **7.54** Therefore, a total **2,162 dwellings** (387 under construction and 1775 not started) from extant planning permissions has been included in the 5Y HLS calculation set out in Table 7.1. A list of such extant planning permissions can be viewed in Appendix 4.

Extant site allocations

7.55 The Council has a number of sites that are allocated for residential development in the adopted Core Strategy (2010), Land Allocations Local Plan (2015) and Worth Neighbourhood Plan (2015).

- **7.56** Sites allocated and with planning permission can be considered deliverable unless there is clear evidence to the contrary. In order to establish whether such evidence exists officers have:
- contacted all land owners to determine their intention of bringing sites forward between 2017 and 2022 and if so, what the phasing for the sites will be; and
- identified sites which are currently being considered as part of the pre-application advice process - sites that are currently subject to positive pre-application advice have been considered deliverable within the 5 year period.
- 7.57 Allocated sites that have been granted planning permission have been included as extant planning permissions to avoid the risk of double counting.
- **7.58** The total housing supply from the Council's allocated sites is 10,273 dwellings. Of these, it is considered that a total 958 dwellings will be delivered on such allocated sites during the 5 year period. Therefore, a total of 958 dwellings from extant site allocations has been applied to the 5Y HLS calculation.

Resolutions to grant

7.59 An application for residential development proposing the erection of 90 dwellings on the allocated land at Chequer Lane, Ash was submitted during this monitoring period and has a resolution to grant permission subject to a S106 agreement that is not yet concluded.

Windfall allowance

7.60 Paragraph 48 of the NPPF allows windfall sites to be taken into account in the 5Y HLS, having regard to the Strategic Land Housing Availability Assessment, historic windfall delivery rates and expected future trends. Windfalls sites are identified in the NPPF (2012) as:

"Sites which have not been specifically identified as available in the Local Plan process. They normally comprise previously developed sites that have unexpectedly become available".

7.61 In determining the Council's windfall allowance, windfall sites have been identified as those which have not been considered as part of the preparation of the adopted Development Plan. Table 7.3 sets out an overview of the Council's windfall allowance calculation:

Table 7.3: Windfall Allowance Calculation

a. Average windfall completions on previously developed sites	140 dpa
b. Average windfall completions on garden land	20 dpa

c. Windfall allowance	120 dpa
(a-b)	
d. SHLAA sites consideration	50% deduction
	60 dpa
e. Application of windfall allowance to 5Y HLS	Apply windfall allowance to years 3,4 and 5 of the 5 year supply period
(d x amount of years in 5 year period)	180 dwellings

- 7.62 The table above shows that an average of 140 dpa have come forward separate to what is allocated in the adopted Development Plan. Additionally, an average of 20 windfall units on sites comprising garden land are expected to come forward each year. Paragraph 48 of the NPPF (2012) requires the removal of garden land from any windfall allowance calculation. Therefore, in compliance with the requirements of the NPPF, the Council has taken a cautious approach and deducted the average garden land windfall completions from the overall average windfall completions; resulting in an average of 120 dpa windfall completions.
- 7.63 In order to avoid the risk of double counting, it is essential that consideration is given to the influence of SHLAA sites during the 5 year period. SHLAA sites are identified for potential inclusion as allocations in the Development Plan. As the Council undertook a Housing and Economic Land Availability Assessment between June and August 2017, it is likely that larger windfall sites identified during 2016/17 will be considered as part of the Local Plan review and in turn may not be regarded as windfall development in the immediate 5 year period. Therefore, as a cautious approach, the Council has taken this into account and applied 50% of the 120 dpa figure to give a total average of 60 dpa windfall completions.
- **7.64** Since 2012/13, the number of windfall completions exceeds the average annual windfall completions rate for a total of 2 years. This demonstrates a strong case to apply the windfall allowance to the last 3 years of the 5Y HLS period (i.e. 2019/20, 2020/21 and 2021/22).
- **7.65** Therefore, the windfall allowance applied to the 5Y HLS calculation is a total of **180 dwellings** (60 x 3 years).

F. 5 year housing land supply

7.66 By applying the above components set out from paragraphs 7.39 to 7.65 to the 5Y HLS calculation, the Council has **5.65** years supply of land for housing and can therefore demonstrate a 5Y HLS.

7.3 Housing Trajectory

- 7.67 The NPPF sets out the requirement for LPAs to provide information on housing policy and performance, including illustrating the expected rate of housing delivery through a housing trajectory for the plan period and setting out a housing implementation strategy for the full range of housing, describing how they they will maintain a 5 year supply of housing land to meet their housing target. The housing trajectory assists the monitoring of both past and anticipated completions across the Plan period and can help indicate at an early stage whether any steps need to be taken to ensure that planned housing requirements are met. It is however, important to note that a housing trajectory is not intended to produce 'perfect forecasts' of the future, nor necessarily absolute answers regarding the past and present delivery. Rather, it illustrates the potential delivery rate of new dwellings, sets out the anticipated supply and the number of dwellings that are predicated to be built over the plan period, apportions previous under delivery over the first 5 years, and sets out what the range of sites in the trajectory is considered capable of delivering over the next 5 years.
- 7.68 Figure 7.4 sets out the housing trajectory for the District over the period from 2014/15 to 2037/38. This shows the current housing supply position in relation to the OAN for housing identified in the SHMA (2017, the solid orange line across the centre of the chart). Different types of sites run in 'waves' through the trajectory period, illustrating the future supply of land for housing in the District, based on sites with extant planning permission, sites allocated in the Core Strategy (2010) and Land Allocations Local Plan (2015) and windfall development. The housing trajectory also highlights the expected cumulative supply of housing across the trajectory period, taking into account under delivery and over delivery against the OAN.
- 7.69 The housing trajectory illustrates that from 2017/18 to 2021/22 the Council has a sufficient supply of housing land to meet the OAN, and if windfall development continues at the current rate then this will ensure the District has a sufficient supply of housing land until 2024/25. However after this date, the Council's supply of housing land falls below the level required to deliver the OAN, meaning more housing sites will need to be found in the future to continue to support housing delivery in the District.

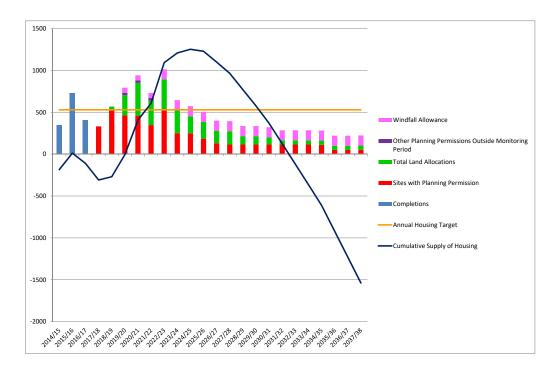


Figure 7.4 Housing Trajectory 2016/17

7.4 Affordable Housing

- **7.70** The provision of affordable housing in the district is a key response to pressures of housing affordability. Affordable housing can either be provided by the Council, other affordable housing providers, or registered social landlords operating locally. New affordable housing can either be the result of the direct construction of new properties or the purchase of open market properties for use as affordable housing.
- 7.71 The Council's policy on affordable housing, DM 5 of the Core Strategy (2010), requires residential development of 15 or more dwellings to provide 30% of the total homes as affordable homes and for developments of between 5 and 14 dwellings to make a contribution towards the provision of affordable housing in the District. (14)
- **7.72** Over the monitoring period 91 affordable houses were granted permission in the District on five sites. However the Council only achieved its target of delivering 30% affordable housing on two sites: The Old Sorting Office, Charlton Green, Dover and land adjacent to allotments, Folkestone Rd, Dover.

¹⁴ A recent Court of Appeal judgement upheld the government decision to exempt developments of 10 houses or fewer from section 106 of the Town and Country Planning Act 1990, which enables local planning authorities to seek contributions from developers to provide affordable housing and mitigate the impact of developments.

- 7.73 Further to this, during the monitoring period, 78 affordable homes were completed in the district on two sites: Aylesham and Timperly Place Sholden (Deal). This equates to 19% of all housing completions.
- **7.74** Whilst progress is being made with the delivery of affordable housing within the district, the percentage delivered continues to fall short of the policy requirement in the Core Strategy (2010) as the average level of affordable housing completions in the district since 2006 is 23.2% (see Table 7.4 below). Whilst this is below the policy requirement, it should be noted that the policy sets out a standard for affordable housing delivery, taking into account economic viability, which may in practise mean that provision is lower, particularly as there are some very low value areas in the district.

Table 7.4 Affordable Housing Completions 2006 - 2016

Year	Total Housing Completions	Total Affordable Homes	Percentage
2006/07	327	64	19.6
2007/08	342	15	4.3
2008/09	269	54	20
2009/10	262	112	42.7
2010/11	201	18	8.9
2011/12	227	67	29.5
2012/13	228	96	42
2013/14	228	28	12.3
2014/15	344	110	31.9
2015/16	726	185	25.4
2016/17	406	78	19.2
Total	3,566	827	23.2 (Av since 2006)

7.75 Furthermore, the SHMA (2017) advised that in order to meet housing need, 167 affordable homes should be delivered in the district per annum, and that the vast majority of these should be for rent with more than half at social rent levels. Table 7.4 clearly shows that the level of affordable housing delivery in the district is below this level (with the exception of 2015/16) and indicates the need to review the Council's strategy to affordable housing provision as part of the preparation of the new District Local Plan.

7.76 In addition to delivering affordable housing on the ground, the Council has also collected £197,010 in S106 Contributions⁽¹⁵⁾ towards the provision of affordable housing in the district. These monetary contributions were collected from four developments in the district.

Rural Exception Affordable Housing

7.77 Policy DM 6 of the Core Strategy (2010) sets out the Council's policy on delivering rural exception affordable housing. There have been no rural affordable housing schemes within this AMR reporting period. The last rural exception site was developed in Goodnestone in 2012.

7.5 Gypsy and Traveller Pitch Provision

- 7.78 Policy DM7 of the Dover Core Strategy (2010) states that the Council will allocate sites to meet the accommodation needs of gypsies, travellers and travelling show people through the production of the LALP (2015).
- **7.79** A Gypsy and Traveller Accommodation Assessment was completed in 2014 which identified a need to deliver 17 pitches over the Plan period (2006 2026). This figure was translated into the Land Allocations Local Plan (2015) which states that the Council will produce a Gypsy, Traveller and Travelling Showpeople LALP to deliver these pitches (Policy LA1).
- **7.80** However, since the adoption of the LALP (2015), 7 Gypsy and Traveller pitches have been permitted, either through the grant of planning permission or at appeal, meaning that there is now a need to plan for 10 pitches until 2026.
- **7.81** Since the LALP (2015) was adopted however, the Government has issued revised Guidance on planning for Gypsies and Travellers (August 2015) which amended the definition of Gypsies and Travellers for planning purposes, and in 2016, the Housing and Planning Act revoked the need for Local Authorities to carry out Gypsy and Traveller Accommodation Assessments (see Section 124). This created a level of uncertainty around planning for Gypsies and Travellers, and as a result the planned work on a Local Plan for Gypsy and Traveller accommodation was put on hold.
- 7.82 The Council has now commissioned Arc4 to update the Gypsy and Traveller Accommodation Needs Assessment which is currently underway. The findings from this updated Study will be taken forward as part of the Council's new District Local Plan.

¹⁵ Planning obligations under Section 106 of the Town & Country Planning Act 1990 (as amended) commonly known as S106 agreements are a mechanism which make a development proposal acceptable in planning terms that would not otherwise be acceptable. They are focused on site specific mitigation of the impact of development. S106 agreements are often referred to as 'developer contributions' - Planning Advisory Service

The Economy

8 The Economy

8.1 Dover represents a reasonably small but productive economy in the wider East Kent area, with the Dover economy seeing strong business growth but a decline in employment over recent periods (in part due to the consolidation of Pfizer).



Figure 8.1 Market Share of the East Kent Economy by Local Authority

8.1 Changes in Employment Floorspace

- **8.2** Floorspace within Dover is dominated by industrial uses, with the total B class employment floorspace in Dover amounting to approximately 603,000 sq m in 2012. Compared to other East Kent local authorities, Dover has the second largest stock of industrial space and the second smallest stock of offices.
- **8.3** Office floorspace has remained relatively constant in Dover, while industrial floorspace grew significantly in 2010/11. The largest clusters of B class floorspace are located in and around Dover Town and Sandwich, with key employment sites located across the District supporting a large share of existing space e.g White Cliffs Business Park, Discovery Park Enterprise Zone, Sandwich Industrial Estate, Coombe Valley Rd, Southwall Industrial Estate. Table 8.1 illustrates the share of total floorspace for offices and industrial uses across the District.

Table 8.1 Share of Total Floorspace for Offices and Industrial Uses Across the District

	Share of Total Floorspace			
	Office Industrial Total			
Dover Town	46%	32%	37%	
Sandwich	44%	19%	28%	

	Share of Total Floorspace		
Aylesham	3%	16%	11%
Deal	5%	7%	6%
Rest of District	2%	26%	18%

8.4 Completions have principally focused on industrial uses, with development slowing over recent years. This is illustrated by Figure 8.2

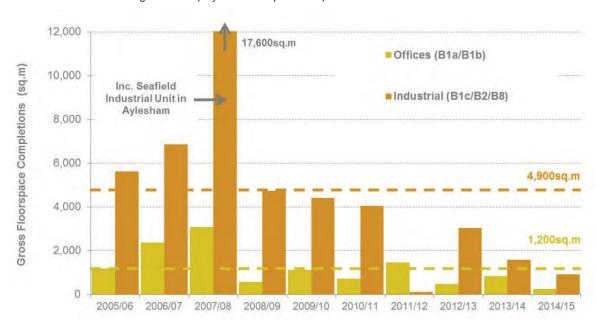


Figure 8.2 Employment Floorspace Completed in the District 2006 - 2016

8.5 While the loss of employment space has been more evenly split across office and industrial uses (see Figure 8.3)

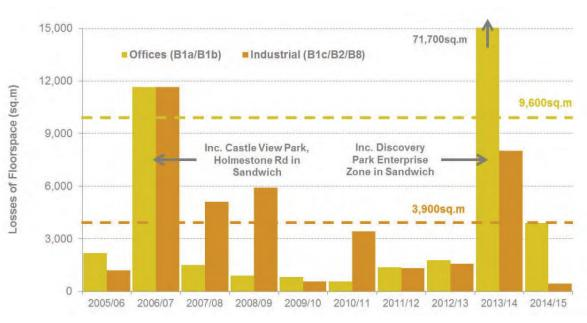


Figure 8.3 Losses in Employment Floorspace in the District 2006 - 2016

This has resulted in positive net completions of industrial space and negative net completions of office space, as illustrated by Figure 8.4.

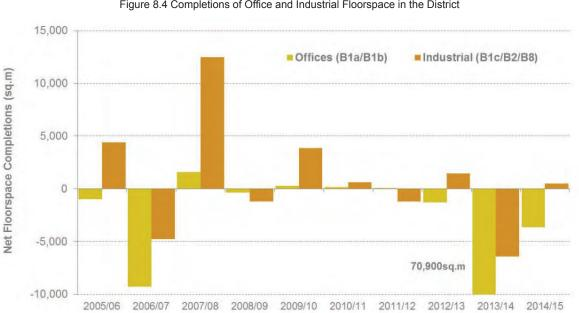


Figure 8.4 Completions of Office and Industrial Floorspace in the District

- Over the monitoring period a total of 4,650 sqm of employment floorspace (B1, B2 and B8 uses) was permitted in the District (see Table 8.2). This is a net overall figure taking into account gains and losses.
- 8.8 The main gains in employment floorspace can be seen in B1c, and B2 and can be largely attributed to two applications at Discovery Park Sandwich.

8.9 The main losses in employment floorspace can be seen in B1a office space, with some of the largest losses in this category coming from Protea House, Market Square and Castle Street in Dover.

Table 8.2 Employment Floorspace Permitted in the District 16/17

Employment Use	Total Gain in Floorspace (Gross sqm)	Total Loss in Floorspace (Gross sqm)	Net Overall Figure (sqm)
B1a	1,395	2,282	-887
B1b	0	0	0
B1c	2,690	0	2,690
Mixed B1	0	580	-580
B2	4,392	1,142	3,250
B8	0	260	-260
B1 - B8	437	0	437
Total	8914	4264	4,650

8.10 Over the monitoring period a total of 1,693 sq m of employment floorspace (in B1a, B1b, B8 & B1-B8) was built and 885 sq m of employment floorspace (in B1c, Mixed B1 & B2 uses) was lost, either through demolitions or change of use, meaning that net completions of employment land were 808 sq m. A further 17,529 sq m of B1a, B1c and B2 floorspace was under construction however, with 90,883 sq m of employment floorspace still not started over the monitoring period. This is illustrated in Table 8.3.

Table 8.3 Employment Floorspace Completed, Under Construction and Not Started in the District 16/17

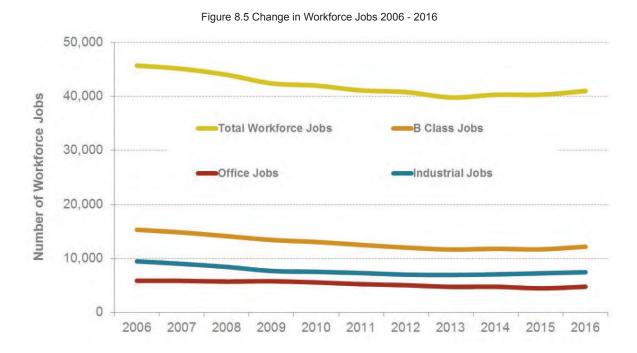
Employment Use	Completed Floorspace (net sq m)	Floorspace Under Construction (net sq m)	Floorspace Not Started (net sq m)
В1а	114	1036	24,945
B1b	64	0	0
B1c	-98	314	32,991
Mixed B1	-580	0	0
B2	-207	16,221	4,366
B8	717	-42	10,276

Employment Use	Completed Floorspace (net sq m)		Floorspace Not Started (net sq m)
B1 - B8	798	0	18,305
Total	808	17,529	90,883

- 8.11 In summary, its clear to see that long term trends in employment floorspace have been replicated in this monitoring period with gains in industrial uses (B1c and B2) and losses in B1a office space.
- **8.12** Furthermore, whilst there have been moderate gains in employment floorspace completed in the District over the monitoring period, there is still a large amount of employment floorspace in the District that is yet to be delivered.
- **8.13** It is also evident that the main focus for employment development in the District continues to be Discovery Park, with some B2 development also underway at Tilmanstone Colliery.
- **8.14** Whilst the high level of investment at Discovery Park is extremely positive for the District, as its a key employment location, the low level of investment at other employment areas in the District is a concern and illustrates that more needs to be done to promote other employment areas such as White Cliffs Business Park.
- 8.15 The Council has recently undertaken a review of its existing economic strategy as part of the Economic Development Needs Assessment (2017) and the findings of this will be taken forward as part of the Local Plan review. In addition to this, the Council also needs to work with developers to progress the development of sites that are currently 'not started' to ensure that they are brought forward in a timely manner.

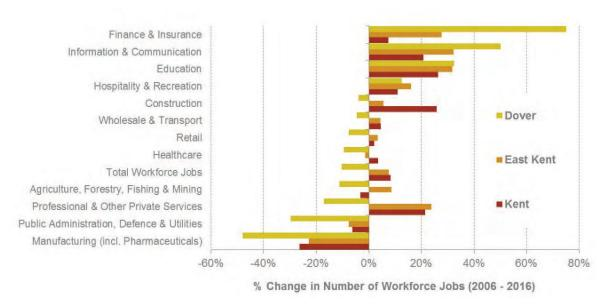
8.2 Jobs

8.16 Dover has recorded a loss of employment (jobs) during the first ten years of the Core Strategy plan period from 2006 to 2016. Over this period the total workforce jobs lost was 4,700 (net figure). The District saw employment losses in a number of sectors, with only education; hospitality and recreation; finance and insurance; and information and communication showing an increase in employment.



8.17 Recent growth has however been proportionately greater in a number of sectors in Dover compared with East Kent and Kent as a whole, as shown by Figure 8.6

Figure 8.6 Change in Workforce Jobs Across the Employment Sectors for Dover, East Kent and Kent



8.18 In absolute terms the majority of sectors in Dover have seen employment losses over the first decade of the Core Strategy plan period, with the strong employment losses recorded in manufacturing largely driven by pharmaceuticals, caused by the contraction of Pfizer in 2010.

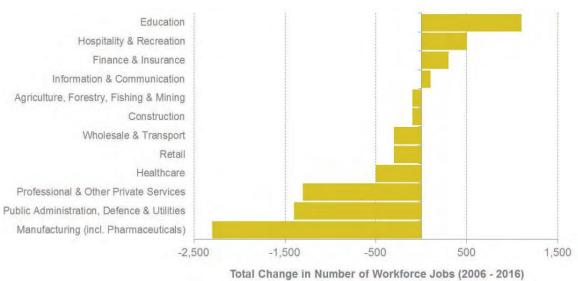


Figure 8.7 Change in Workforce Jobs Across Employment Sectors in Dover

- 8.19 Dover's workforce mostly live in the District (71%), Thanet (8%), Shepway (8%) and Canterbury (7%), and Dover's residents mostly work within the District (67%), Canterbury (10%), Shepway (9%), Thanet (4%) and Ashford (3%). Overall, the District has a net commuting outflow of 6,900 workers with a self-containment rate of 67%. However, there has been an increase in out-commuters and decline in in-commuters since 2001.
- **8.20** The District has a moderate performing labour market which has supported a relatively productive workplace. Recent workplace earnings within Dover are achieving a greater level than other East Kent Local Authorities, however the District has moderate residence earnings compared to other East Kent local authorities. There has also been a relatively low growth in earnings in the District over the last decade, with residence earnings achieving a greater relative gain.

Changes in Jobs Over the Monitoring Period

8.21 Table 8.4 shows ONS figures for the total jobs ⁽¹⁶⁾in the District and the jobs density for the District, and compares these to the figures for Kent and Great Britain as a whole. ONS figures take around 2 years to be published – the most up to date figures are therefore from 2015.

Table 8.4

Area	Jobs Figure	2012	2013	2014	2015
Dover	Jobs Total	37,000	42,000	41,000	40,000
	Jobs Density	0.55	0.62	0.61	0.59
Kent	Jobs Total	661,000	685,000	709,000	727,000

The total number of jobs is a workplace-based measure and comprises employee jobs, self-employed, government supported trainees and HM Forces

Area	Jobs Figure	2012	2013	2014	2015
	Jobs Density	0.72	0.74	0.76	0.78
Great Britain	Job Total	31,957,000	31,654,000	32,621,000	34,059,000
	Jobs Density	0.78	0.80	0.82	0.83

- 8.22 In 2013 the economy was emerging from recession and this is evident in the significant increase in jobs in the District from 37,000 to 42,000. However since 2014, the District has experienced a decrease in jobs from 41,000 to 40,000. The Business Register and Employment Survey (BRES) (17) shows that the District has lost 700 employee jobs over the monitoring period. Looking at these figures more closely there are gains and losses across a number of sectors. However, the sector with the largest loss over the monitoring period is 'human health and social work activities' with a loss of 800 jobs, in fact the same sector shows an 800 increase in the previous period 2014/15. KCC who have published this bulletin have highlighted this figure as potentially unreliable and if the number of jobs in the District is considered without this sector being included there is no overall change in the monitoring year. However, it will be necessary to monitor this going forward particularly given there have been gains in jobs on both the county and national level.
- **8.23** Jobs density is the ratio of total jobs to the working age population aged 16-64. In 2015 jobs density in the District declined slightly to 0.59 (per one of the population), however increased in both Kent (to 0.78) and nationally (to 0.83). As a result there is now a growing divide between the District and the county as a whole. An under-supply of jobs in the District will also lead to potential increases in out-commuting and higher numbers of people claiming job seekers allowance if they cannot find work.

Unemployment Levels

- 8.24 The level of unemployment in an area is one of the most closely followed indicators of economic health and can be measured in several ways. The most literal measure of unemployment comes from the ONS annual population survey (via NOMIS). This indicates the percentage of people of working age who are not currently in employment, except where they are economically inactive (for example because they look after family at home or have retired). By this measure the current (2016/17) unemployment rate for the District is 5.0%. This is a significant improvement on past figures and represents a downward trend in unemployment. The District still has a slightly higher unemployment rate than the national figure of 4.7% however.
- **8.25** Rates of Job Seekers Allowance (JSA) claimants are another means of monitoring unemployment. JSA is intended to address the financial hardship of unemployment, but not every unemployed person is eligible to claim for example, the income of an unemployed person's spouse may put their household income

above the main threshold. Many unemployed people also choose not to claim JSA for a variety of reasons. JSA claimant rates are therefore a better indicator of the actual deprivation caused by unemployment. As JSA figures indicate the actual number of claimants, they are also more reliable than overall unemployment figures which are estimates based on a sample.

8.26 In June 2017 the rate of JSA claimants within the District of Dover was 2.3%, showing that the number of JSA claimants has increased slightly since last year and remains higher than the national average of 1.9%.

Skills

8.27 Since 2006, there has been an uplift in qualification attainment for the local population supporting the Dover economy.

Table 8.5 (Nomis data)

	2006	2007	2008	2009	2010	2011	2012	2013	2014	2015	2016
NVQ4 and above	9,800	15,600	14,600	14,900	19,900	18,900	12,500	22,000	19,400	18,600	22,500
NVQ3 and above	23,600	29,700	31,200	28,500	30,900	33,400	31,400	37,100	32,600	31,300	34,000
NVQ2 and above	42,500	45,300	45,100	42,100	43,100	50,100	46,800	50,400	45,800	46,600	47,400
NVQ1 and above	51,100	52,300	53,300	53,400	53,700	58,600	57,500	58,300	57,000	57,900	58,300
Other or no qualification	12,200	12,000	14,200	15,200	13,200	7,800	10,900	7,200	11,000	9,100	6,500

8.28 Table 8.5 shows that the number of people in the District with NVQ level 1 to 4 has increased dramatically over the Plan period, whilst the number of people with no or other qualifications has practically halved.

9 Environment and Sustainability

9.1 This chapter looks at the District's environment and the sustainability of new development; across a range of topics including the historic environment, open space, energy, and transport.

9.1 Environment

9.2 Dover District has a very diverse landscape comprising coastline; broadleaved woodland; grasslands; areas of outstanding natural beauty; agriculture; parks and gardens; sites of special scientific interest; and open countryside.

Kent Downs Area of Outstanding Natural Beauty

- **9.3** Dover District has an area of 31,892 hectares, with a coastline of 32 kilometres. Approximately 6,900 hectares (21%) of the District is designated as part of the Kent Downs Area of Outstanding Natural Beauty, with 876 hectares (3%) of this designated as heritage coast.
- **9.4** The Kent Downs AONB Management Plan was first published in April 2004, and revised in 2009 and 2014. The management plan sets in place clear aims, policies and actions for the conservation, management and enhancement of the AONB for a five year period in addition to setting a longer term vision. The Kent Downs AONB Management Plan has been formally adopted by each of the Local Authorities who have the AONB in their area (including Dover District Council).
- 9.5 Up on the Downs has created, restored and improved 175ha of chalk grassland habitat for the benefit of wildlife and people within and adjacent to the AONB, including the creation of two new nature reserves. In addition, it has improved the condition of 16 20th century military structures and four Scheduled Monuments within the AONB and vastly increased the understanding of the South Foreland Lighthouse, helping to ensure its long term conservation. Lastly, the creation of an Access for All path at Langdon Cliffs has greatly improved the visitor experience at the White Cliffs of Dover, whilst significantly reducing the impact of visitor pressure at this iconic site.
- 9.6 Over the monitoring period 44 dwellings were granted planning permission in the AONB, amounting to 25,594 sq m (total site area). Of these 44 dwellings, 29 came from one application off Folkestone Road, Dover towards Maxton.

Protection of the Countryside

9.7 The Core Strategy recognises the highly diverse nature of the District's landscape. Policy DM15 of the Core Strategy concerns the protection of the Countryside and Policy DM1 of the Core Strategy concerns development outside settlement boundaries.

9.8 Over the monitoring period 438 dwellings were granted planning permission outside settlement confines. Of these, 69 dwellings were adjacent to settlement confines and 369 were completely outside. The majority of these homes were granted at Aylesham (277), Bisley Nursery in Worth (32), Woodnesborough Lane, Eastry (12), Albert Road (15 out of 142).

Green Infrastructure Delivery

- 9.9 Provision of open space is guided by the standards adopted as part of the Land Allocations Document (DM 27) and associated strategies, including the Review of Play Area Provision 2012-26. The Council's review of Play Area Provision 2012 2026 identified the St Radigunds ward as being deficient in play provision. The Council met its objective during this monitoring year when it constructed the St Radigunds play area project at the Triangles Community Centre. This project was informed by consultation to identify the local communities' preferences.
- **9.10** Other play area providers have also been actively increasing capacity of their facilities. For example, within the monitoring period Wingham Parish Council is developing a project to replace the local play area and to provide a Multi-Use Games Area (MUGA).
- **9.11** The Review of Play Area Provision 2012-26 still provides useful guidance, but the majority of projects listed have now been delivered. Furthermore, new play areas have been provided and others have been removed, for example at Freemen's Way Deal. It would now be worthwhile considering an update to the strategy.
- **9.12** The adopted Parks and Amenity Open Spaces Strategy placed a very high priority on raising standards and capacity at the District's most popular park, Kearsney Abbey. The Heritage Lottery and Big Lottery funding awarded a £3 million grant to restore Kearsney Abbey and Russell Gardens. The grant was awarded in July 2016 and DDC are in the delivery stage of the phased project which runs until June 2020.
- 9.13 The plans include:
- Restoring Thomas Mawson's designed listed structures for Kearsney Court within Russell Garden
- Celebrating the parks' unique heritage including mills, ecology, people and landscapes through new activities and interpretation
- Creating a multi-use extension to the Grade II listed Billards room and Cafe in Kearsney Abbey to facilitate new education, training and volunteering programmes
- Raising standards across the parks to apply for Green Flag status
- **9.14** The main gap in provision of parks and amenity open spaces identified in the strategy was a lack of strategic level provision in Sandwich. A report to Cabinet in March 2016, defined the 'Sandwich Town Walls' site, consisting of open spaces around the town that are linked by the historic walls. This has been adopted as a strategic site in addition to the six sites defined in the Parks and Amenity Open

Spaces strategy and the Sandwich Parks Project. The Council will start to write a bid document for an HLF type funded project in early 2018. This will be called the Sandwich Parks Project and it is hoped that this will join all of the pieces together in one bid consideration is being given to adding Gazen Salts to this project.

9.2 Sustainability

Energy

- 9.15 Indicator 11 of the Core Strategy is concerned with making more efficient use of natural resources. In 2006 average domestic water consumption was 160 litres per person per day, with latest figures showing that this has fallen to 150 litres per person per day⁽¹⁸⁾. In 2006 average domestic electricity consumption was 4,164 kWh per person, with latest figures showing that this has decreased to 3,844 kWh per person, with latest figures domestic gas consumption was 16,615 kWh per person, with latest figures showing that this has decreased to 12,234 kWh per person⁽²⁰⁾. This shows that overall there has been a decline in the use of natural resources in the District over the first half of the plan period, which is a positive trend.
- **9.16** Whilst the number of renewable energy schemes being developed in the District is growing, there haven't been any applications granted permission over this monitoring period.

Sustainable Transport

- **9.17** Indicator 8 of the Core Strategy is concerned with improving the ease of travel and encouraging walking, cycling and use of public transport.
- **9.18** The Core Strategy aims to increase sustainable commuting by 2% from the base figure across all modes. The Census records the percentage of the population in an area that commute by rail, bus, cycle and foot. In 2001, 2% of people went by rail, 4% by bus, 3% by bike and 12% on foot; in 2011, 2.3% of people went by rail, 2.3% by bus, 1.3% by bike and 7.7% on foot.
- 9.19 This shows that trends in the use of sustainable transport have worsened rather than improved, meaning that more measures need to be put in place to promote sustainable transport use in the District to meet the 2026 Core Strategy target.
- **9.20** Core Strategy Indicator 8 also identifies the High Speed 1 train service as being a key mechanism for measuring whether the ease of travel and use of public transport has improved in the District. High Speed 1 came into operation from Dover Priory Railway Station in December 2009, making Dover just over an hour away from London in commuting times. The service has since been extended to Deal, Sandwich and Martin Mill.

¹⁸ Kent State of the Environment Report 2015

¹⁹ DECC, Business Intelligence KCC 2013

²⁰ DECC, Business Intelligence KCC 2013

- **9.21** In 2012/13 904,970 passengers entered and exited Dover Priory, this rose to 943,970 passengers in 2013/14 and 961,174 passengers in 2014/15 (Office of Rail and Road, Estimates of Station Usage). However for 2015/16 the number of passengers entering and existing Dover Priory fell to 883,394 (Office of Rail and Road, Estimates of Station Usage).
- **9.22** This fall in passenger numbers may however be explained by the fact that the line between Dover Priory and Folkestone West was closed for a number of months in 2016 whilst emergency repair works were carried out on the sea wall adjacent to the railway line.
- 9.23 Whilst the initial upward trend in the use of Dover Priory Station and High Speed 1 for commuting is encouraging, the fall in passenger numbers in 2015/16 is concerning and will need to be monitored, especially as passenger volumes at Dover Priory are still relatively modest compared to other stops on the High Speed line, and efforts need to be made to capitalise more on the High Speed line in the District through the construction of car parking facility adjacent to the railway station.

Sustainable Construction

9.24 Policy CP5 sets out the Council's requirements for sustainable construction standards. Whilst the Council is continuing to implement the part of the policy relating to BREEAM (the Building Research Establishment Environmental Assessment Methodology), it is no longer seeking to ensure that new development meets the Code for Sustainable homes requirements under the policy. This is due to the fact that the Government has withdrawn the Code for Sustainable Homes and replaced it with optional additional requirements under the Building Regulations which can only be implemented through a new policy in a local plan. Any such policy must be underpinned by a local justification for implementing the additional requirements and an economic viability assessment to demonstrate that they would not place undue financial burdens on development. The Council will consider this issue as part of the preparation of the new Local Plan and in the meantime will not implement the parts of policy CP5 that relate to residential development. The remainder of the policy relates to non-residential development, and is not affected by the Government's changes and continues to be implemented by the Council.

9.3 Historic Environment

9.25 This section sets out progress with the implementation of the Heritage Strategy and monitors changes in the historic environment in the District.

Changes to the National Heritage List for England

9.26 Over the monitoring period there has been one new heritage asset in the District added to the list with the designation of a pair of acoustic mirrors in the Fan Bay as a scheduled monument. There has also been an upgrade of the Maison Dieu in Dover from grade II* listed building to grade I.

9.27 There have been no new entries on the Heritage England risk register during the monitoring period.

Heritage Assets

9.28 A variety of conservation projects are currently being undertaken across the District to safeguard the future of important heritage assets for all to enjoy. An example of this work is given below.

Case Study: Western Heights Heritage and Landscape Appraisal

• Kent County Council provided a significant contribution of £12,000 towards the development of an appraisal bringing together the built heritage and landscape of the Dover Western Heights. The aim of the appraisal is to inform recommendations for future vegetation management of the Western Heights based on an understanding of the areas heritage, landscape and amenity value. The appraisal advances actions in the Dover Western Heights Masterplan and it is intended that it will be followed by more detailed surveys to further our understanding of the ecology of the Western Heights and how the landscape and built heritage is used by particular species.

Conservation Area Appraisals

- 9.29 The Heritage Strategy identified the need for a programme of Conservation Area appraisals in order to facilitate understanding of the special interest of the Conservation Areas, and to enable management and monitoring of the areas through the development of guidance and advice, and the widening of Article 4(2) Directives.
- Nelson Street Deal Conservation Area Appraisal: A review of the Nelson Street Deal Conservation Area Appraisal drafted by the Deal Society was adopted by Cabinet in January 2017. The recommendations included the extension of the boundary, which was approved in May 2017. Work has progressed on implementing an article 4 direction on the newly defined conservation area in order to manage changes such as replacement of windows to residential properties in order to help preserve the character and appearance of the conservation area.
- Waterloo Crescent Conservation Area Appraisal: The draft appraisal was carried out by the Regeneration Delivery in the early autumn of 2016 and following a period of public consultation was adopted in May 2017. Further work will be undertaken to develop design guidance on the replacement of windows in response to the recommendation within the appraisal.

Archaeology Projects

- **9.30** The Heritage Strategy made a number of recommendations intended to improve knowledge and understanding, and generate greater interest in the archaeology of the District. Some of these projects are described below.
- Development of an Urban Archaeological Database: work continues by Kent County Council Heritage Team on the development of an Urban Archaeological Database for Dover; a detailed database and mapping system recording all known archaeological discoveries in Dover which will help planners and developers prepare and assess development proposals with much more confidence in their decision-making and thereby help to conserve Dover's remarkable heritage. The first stage of collating and mapping the information is to be completed by the autumn of 2017 and further funding will be sought for the development of an Archaeological Plan which will seek to characterise and identify priorities for the conservation and management of the archaeology.
- Review of historic parks and gardens: volunteers from the Kent Gardens
 Trust have completed the review of the Districts historic parks and gardens with
 support from DDC, KCC and a gardens expert. The reports will be available in
 spring 2018.

103

Infrastructure

10 Infrastructure

10.1 The Council's Adopted Core Strategy sets out what infrastructure is to be provided in the District over the plan period. Appendix 5 indicates what infrastructure has been delivered, which projects are in the process of being delivered, and which have not yet been delivered.

10.1 Infrastructure Delivery

- **10.2** A number of important infrastructure delivery projects were completed during the reporting period, many of them listed in the adopted Infrastructure Delivery Plan, but some in addition to the plan.
- 10.3 The Council's Indoor Sports Facilities Strategy (2016) sets out an understanding of the current and future supply of demand issues for key sporting facilities across the district. Specifically, the Strategy highlighted the low level of swimming provision across Dover and recommended that the Council continues to support plans for new swimming pool provision to address this. Additionally, the Land Allocations Local Plan (2015) identified that the current facilities provided at the Dover Leisure Centre do not meet current expectations and needs and in turn set out objectives to investigate the potential building of new facilities on the existing sites or whether the Dover Leisure Centre site should be relocated or redeveloped.
- 10.4 In March 2017, a planning application for a new £26 million Dover District Leisure Centre was submitted. The new leisure centre is on a 2.1 ha site based in Whitfield to replace the existing 40 year old Dover Leisure Centre. Facilities at the new leisure centre are to comprise: a county competition standard 8 lane swimming pool with seating for 250 people, along with a learner pool with moveable floor; 4 court sports hall; squash courts; multi-function room; fitness gym; fitness studios; clip 'n' climb walls; and a café. The new leisure centre will also feature 2 outdoor 3G artificial pitches for five-a-side football.
- **10.5** The HS1 rail link to London was reinstated on 5 September 2016 following £39.8m repairs to a damaged section of sea wall.
- **10.6** Provision of a roundabout linking the A256 to the Whitfield Urban Expansion (Richmond Park) is now completed.
- **10.7** In addition, works on a key road scheme in Dover comprising junction improvements at the Prince of Wales and York Street roundabouts on the A20, along with improved access to Union Street continued throughout the monitoring period In particular, the replacement of the Prince of Wales roundabout with a Mova Smart system traffic lighted junction was completed in February 2017.
- 10.8 Dover District Council have awarded a contract to Adspace 2000 to replace and maintain 46 new bus shelters across the District. Additionally, 2 new bus shelters have been installed in Deal funded by KCC. The Council is aware that some parish councils have also installed bus shelters during this period.

10.2 Development Contributions

Community Infrastructure Levy

- **10.9** The Community Infrastructure Levy (CIL) was introduced to allow local authorities to raise funds from developers undertaking new building projects in their area. CIL is in effect a levy used by local authorities to fund the provision of local or sub-regional infrastructure.
- **10.10** On 6th April 2011, the Council agreed in principle for the need to prepare a Charging Schedule for the purposes of the CIL. The Council consulted on a CIL Preliminary Draft Charging Schedule in December 2012, and a viability study of the proposals was commissioned in December 2013. In March 2015, the Planning Advisory Service supported an independent review of the information gathered so far and the Council is considering the results obtained.
- **10.11** Since the introduction of CIL, the legislative basis underpinning the levy has been amended by the Government on a number of occasions. Through this, the Government has sought to introduce a number of exemptions to CIL which has undermined the effectiveness of the levy as a way of funding infrastructure.
- **10.12** As it stands, the Council does not operate a CIL and there are currently no plans to prepare and adopt a CIL Charging Schedule. Funding sources for infrastructure delivery will be investigated as the preparation of the new District Local Plan advances and the Council will continue to work closely with partners to address existing deficiencies and secure appropriate levels of funding.

Monitoring S106 Agreements

- **10.13** The District Council has established a system which monitors the progress of developments to ensure that S106 contributions are collected when they reach the relevant triggers. The Council records and manages income received from S106 agreements to ensure that these financial contributions are spent in a timely and effective manner.
- **10.14** Over the monitoring period the Council secured £744,518 in S106 contributions from developments across the District. Of this figure, Dover District Council received £543,703 to assist in the delivery of: affordable housing, children's play space, community space, the Thanet Coast Mitigation Strategy, a Community Development Officer for Aylesham Garden Village, and school playing pitches. The remainder of the contributions passed to Kent County Council for the delivery of transport projects, libraries, social facilities and education.
- 10.15 Contributions secured through S106 agreements in this monitoring period are £379,875 less than last year. This can be explained in part by the fall in the number of housing completions as S106 payments are often triggered on

commencement of development or by a certain number of occupations and as a result there is a correlation between housing activity/completions and S106 collections.

10.16 Table 10.1 illustrates which sites have contributed towards infrastructure delivery over the monitoring year from developments in the District.

Table 10.1

Development	Category	Amount (£)	
DOV/13/01037	Children's equipped play space	3,306	
Snowdown Working Mens Club			
DOV/00842	Thanet Coast & Sandwich Bay Special Protection area &	6,042	
Land at Salvatori, Preston	Ramsar Mitigation Strategy		
DOV/13/01008	Affordable Housing	8,987	
St John's Ambulance, Mill Hill			
DOV/12/00460	Thanet Coast & Sandwich Bay Special Protection area &	1,668	
Hammill Brickworks	Ramsar Mitigation Strategy		
DOV/11/00965	Community Space	3,935	
Woodnesborough Village Hall			
DOV/00120	School Pitch Contribution	96,116	
Aylesham development	Play Area Contribution	100,852	
DOV/07/01081, DOV/01095 Aylesham development	Community Development Officer	17,854	
DOV/12/00700	Affordable Housing	37,169	
Blue Berries Early Care and Education Centre, Sandwich			
DOV/00455	Affordable Housing	16,804	

Development	Category	Amount (£)	
59 The Marina, Deal			
DOV/00873	Children's Play Space	30,735	
Cannon Street, Deal			
DOV/01010	Thanet Coast & Sandwich Bay Special Protection area &	64,205	
Whitfield Urban Expansion	Ramsar Mitigation Strategy		
DOV/01167	Affordable Housing	134,050	
Land at 104-106 Church Lane, Deal	Play Area Contribution	6,590	
DOV/00976	Bus Service Contribution	15,390	
Lidl Foodstore, White Cliffs Business Park			
	Total	543,703	

Strategic Sites

108

11 Strategic Sites

11.1 The Council is in the process of delivering a number of strategic sites across the District that are allocated in the Core Strategy (2010) and Land Allocations Local Plan (2015). This chapter provides an update on the progress being made to deliver these sites.

11.1 The Port of Dover and Dover Waterfront



Figure 11.1 Image of Dover Waterfront, taken from above the Western Docks

Dover Waterfront

- 11.2 Policy CP8 of the Core Strategy (2010) allocates the Dover Waterfront site for a mixed use scheme including retail (A1 uses up to 20,000 square metres floorspace), restaurants, cafés and drinking establishments (A3 and A4 uses up to 7,000 square metres), assembly and leisure (D2 uses up to 15,000 square metres), residential (C3 use of at least 300 homes), offices (B1) and hotel (C1) uses.
- 11.3 In view of the importance and complexity and to enable communities to help shape the proposals for the Dover Waterfront, there is a need for development to be proceeded by the preparation of a masterplan (criterion of Policy CP8). Alongside the masterplan it has been identified that there is a need for a public realm,

environmental and highway improvement strategy for Dover Waterfront to the Town Hall (via the Market Square) and Dover Priory Railway Station to the York Street junction with Townwall Street.

- 11.4 Officers from DDC have been working in partnership with Dover Harbour Board, a landowner, a range of stakeholders and local organisations on proposals for the Dover Waterfront AAP area. The work will create a mixed use development that will complement and build on the momentum that will be generated when the St James' development opens. It will improve connections with the town centre and create a continuous commercial area stretching from the St James' development to the seafront. The site's location offers a unique opportunity to create a mixed waterfront development but it also brings with it the challenge associated with bringing forward a regeneration scheme next to a busy trunk road in a manner that complements the town centre.
- **11.5** The proposed timetable for the production, consultation and adoption of the Dover Waterfront AAP is set out in Chapter 3 of the Council's revised LDS dated September 2017.

Western Docks Revival Project (WDRP)

- 11.6 The Dover WDRP aims to create a transformed waterfront with a new marina pier and curve to attract a host of shops, bars, cafés and restaurants within Dover's unique backdrop of the harbour, cliffs and castle. The project will also involve the relocation and further development of Dover's cargo business with a new cargo terminal and distribution centre. This will create greater space within the Eastern Docks for ferry traffic and much needed high quality employment opportunities for local people. Kick starting the wider regeneration of Dover.
- 11.7 Dover Harbour Board is currently carrying out a number of enabling works associated with the Terminal 2 development, approved under the Harbour Revision Order 2012 granted by the Secretary of State at Western Docks. The current works fall short of delivering the full Terminal 2 Scheme, but proposes an interim development to meet current port operational and regeneration objectives.

11.2 Mid Town Dover





- 11.8 Policy CP9 of the Core Strategy (2010) allocates the Dover Mid Town area for mixed use development of C2 uses (residential institutions), C3 uses (residential of at least 100 homes), A1 shop uses, A3 restaurant and café uses and A4 Drinking establishments uses (of up to 15,000 square metres), D1 (non-residential institutions), the redevelopment of South Kent College (around 5,000 square metres), and parking to serve the development and the town centre.
- 11.9 The development of Dover Mid Town area is considerably behind the milestones set in the delivery programme in the Core Strategy (2010) which estimated that plans and construction phases of this area would now be complete. However, there are a number of challenges in the development of the 'Mid Town' site due to complex land ownership and physical constraints on site as part of this area falls within flood zone 3. Due to time and resource constraints the Council is not currently pursuing a masterplan for this site however this will be kept under review.

11.3 Former Connaught Barracks Complex



Figure 11.2 Aerial view of Connaught Barracks

- 11.10 Policy CP10 of the Core Strategy (2010) allocates the former Connaught Barracks complex for residential development (C3 use), with 500 dwellings planned for the site.
- 11.11 The Homes and Communities Agency (HCA) has transferred the ownership of two parts of the former Connaught Barracks site (Fort Burgoyne and the former training area) to the Land Trust.
- **11.12** Progress is being made to bring forward the rest of the site:
- Planning permission has been granted for the Officers' Mess site (64 units) and the HCA are now promoting this to the market in efforts to secure its delivery;
- The buildings on the site have now all been demolished to facilitate the release of the land for residential development; and
- The HCA are undertaking further work on utilities.
- 11.13 The development of Connaught Barracks is considerably behind the timescales set out in the delivery plan in the Core Strategy (2010), mainly due to its complex nature and infrastructure issues set in a sensitive setting. Owing to the fact that this is one of the Council's second largest strategic allocation pressure has been put on the HCA to bring forward this site in a comprehensive and timely manner.

11.4 Whitfield Urban Expansion

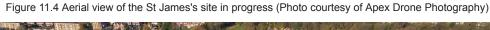




- 11.14 Policy CP11 of the Core Strategy (2010) allocates the site to the west, north and east of Whitfield for an urban expansion comprising of at least 5,750 homes supported by transport, primary education, primary health and social care, utility services and green infrastructure together with retail, financial and professional offices, eating and drinking establishments (Use Classes A1 to A5).
- **11.15** The Whitfield Urban Expansion (WUE) SPD was adopted by the District Council in April 2011. Outline planning permission for 1,250 homes has now been granted under Phase 1 of the WUE and the planning conditions have now been discharged.
- **11.16** Work is now complete on the Abbey homes development, on the land east of the Sandwich Road.
- 11.17 During the monitoring period a new roundabout was constructed and opened on the A256 which will ultimately provide access to the east of Whitfield development. An initial sub phase of 90 dwellings is now well underway, with 37 units being completed and 21 homes under construction this monitoring year. However, the issue of sewerage still needs to be resolved and is subject to an appeal by Phillip Jeans which will be heard by the Planning Inspectorate in December 2017.

- 11.18 An outline planning application for Phase 2 of the WUE, comprising 1,190 dwellings, in the areas of Parsonage Whitfield and Shepherd's Cross (areas identified in the Whitfield SPD) is waiting to be determined.
- **11.19** A planning application by Abbey Homes for the erection of 133 dwellings off the south side of Singledge Lane was refused planning permission on a range of issues and is now the subject of appeal. An application for 100 dwellings on the same site has recently been submitted by Abbey Homes by not yet determined but this is outside of the monitoring period.
- 11.20 The construction of new roundabout on the A256 and the progress on site is now being made on site to deliver an initial sub phase of Phase 1 is extremely positive news although it must be acknowledged that the overall timetable for the delivery of the WUE at least 3 to 4 years behind the Core Strategy Programme.

11.5 St James's, Dover





- 11.21 The redevelopment of the St James's Area for a mixed use scheme including B1 employment, retail, residential, leisure and tourism uses is covered by Saved Local Plan Policy AS9 from the Dover District Local Plan 2002.
- 11.22 The Council has granted planning permission for:
- a mixed use development comprising of 7,473 sq m of retail (A1) floorspace,
 1,422 sq m of restaurant (A3) floorspace,
 2,472 sq m of community (D1 for

- cinema) floorspace & loss of 8,000 sq m office (B1a) through the demolition of Burlington House; and
- a 4 storey building for use as a hotel with separate restaurant/bar, providing 108 bedrooms and 827 sq m of restaurant (A3) floorspace.
- 11.23 Construction of the St James's lesiure and retail development in Dover Town Centre is well advanced with a planned opening in 2018.
- 11.24 St James, Dover is being developed by Bond City and has been funded by Legal & General Real Assets who committed £53.25m to acquire and fund the development in 2016. The scheme is over 80% pre-let.

11.6 Discovery Park Enterprize Zone



Figure 11.5 Image of Discovery Park, Sandwich

11.25 Discovery Park Enterprise Zone, formerly Pfizer's Research and Development facility, at Sandwich has an established employment function. It is the largest employment site in the District and comprises around 280,000 sq m of high quality research and development buildings, offices and ancillary facilities set within a landscaped campus. Having achieved Enterprise Zone (EZ) status in 2011, the site offers business rate discounts, has the potential for improved superfast broadband and future capital allowances to investors and occupiers on site.

- 11.26 Discovery Park Enterprise Zone is being marketed towards life sciences, Research and Development (R&D) and business start ups and should remain the focus for high tech research companies making the best use of the existing high quality buildings and facilities and marketed towards businesses that are not going to locate in the White Cliffs Business Park (WCBP).
- 11.27 Discovery Park is now one of the UK's top performing EZs and is home to over 150 companies and over 3,346 people from established organisations to emerging start-ups in the fields of life science, pharmaceuticals, biotechnology, science and technology and has a vibrant community of skilled professionals sharing knowledge and expertise.
- 11.28 Over the monitoring period the Council has granted planning permission for 2 applications relating to this site;
- Erection of an algae farming facility with associated external loading area and vehicular access (B1c 2,304 sq m)
- Erection of new research and development and manufacturing unit, ancillary office floorspace (B2 4,230 sq m)

(11.1)

End Notes

11.1 All photographs used in this section of the AMR are the property of Dover District Council. Crown Copyright all rights reserved.

118

Overall Conclusion

twelve Overall Conclusion

12 Overall Conclusion

- **12.1** The Dover District Core Strategy was adopted in 2010, and covers the period from 2006 to 2026, meaning that the Council is now over halfway through the adopted Plan period.
- **12.2** With regard to the outcomes of this monitoring period (2016/17) detailed in previous chapters, Table 12.1 sets out the key objectives of the Core Strategy and identifies whether each objective has been met. It should be noted that green represents those objective that have been achieved whilst orange indicates those that have been partly achieved and red identifies those that have not been achieved.

Table 12.1 Key Objectives of the Core Strategy (2010)

Indicator	Key Objective
Housing	Deliver 10,100 homes by 2026 (equating to 505 dwellings per annum)
	Maintain a supply of suitable housing sites
	Deliver the urban expansion at Whitfield - 5,750 new homes
	Provide a better mix of housing to attract families to the District
Employment	Deliver 6,500 jobs by 2026
	Deliver 54,000 sqm retail floorspace in the District, with the majority being within Dover Town
	Improve the skill level of the resident population
Social	Support a population increase of around 15,500 and an increase in working age population of 4,300 people
	Have no areas falling within the most deprived 20% in England
Environmental	Make better use of the District's historical assets
	Maintain and enhance the District's green infrastructure

12.3 The above table demonstrates that whilst progress has been made in some areas against the objectives of the Core Strategy such as those regarding the environment and skills attainment, the Council has not achieved as much in relation to demographic and housing mix objectives. Additionally, the Council has neither met objectives concerning levels of deprivation and jobs and retail floorspace provision nor the delivery of suitable homes across the District.

Appendix 1 Monitoring Indicators

Table 1.1 Core Strategy Monitoring Indicators

Objective	Measurement	Base Figure	Latest Data	2016 Target	2026 Target	Comments
1 - Population and labour supply growth	Total Population	104,800 (2007)	113,100 ⁽¹⁾		111,500	Core Strategy 2026 target already exceeded in 2016
	Working age population (16-64)	73,800 (2001)	67,700 ⁽²⁾		72,100	
2 - Transformation of Dover town	Retention of shopping spend	Convenience 71% (3)	Comparison 44.5%(5)		92%	Analysis from the recent Canterbury Retail Study (2015) indicates that Canterbury City Centre has increased its market share of total comparison goods expenditure from Dover's shopping catchment in the past 5 years. This may indicate that the District has lost a greater proportion of its comparison expenditure since the last Retail Study. However, this recent work doesn't analyse

Objective	Measurement	Base Figure	Latest Data	2016 Target	2026 Target	Comments
						leakage of comparison expenditure to other areas and so it is not possible to adjust the overall figure.
						This retention figure of shopping spend will be reviewed as part of the Council's Retail & Leisure study which is currently underway.
3 - Improved housing range	Local Authority housing stock	4,646 (HSSA 2008)	4,375(6)			
and choice	Total housing stock	48,340 (HSSA 2008)	53,210 (7)		59,500	
	Registered Social Landlord Stock	2,101 (HSSA 2008)	2,584 (8)		5,350	
	Rank in Kent by new Residential build rates	12th (2006)	7th ⁽⁹⁾		7th	No new data available
4 - Progress with Middle/North Deal investigation	Completion of Investigation and Preparation of Area Action Plan		Work is currently underway to prepare a Deal Transportation Study along side work on a North Deal Study	Land Allocations Docum adopted and implementation started. Work undertaken with landowner.	Land Allocations Document adopted and implementation started. Work undertaken with landowner.	An Area Action Plan is no longer required. Development to come forward via the normal planning process.

Objective	Measurement	Base Figure	Latest Data	2016 Target	2026 Target	Comments
5 - Economic performance	Total employment in the district	47,700 (2006)	40,000(10)		54,200	
	Increase in economic activity rate	77%	81.6% ⁽¹¹⁾	82%		
	Increase the business stock	35 businesses per 10,000 population	47.7 businesses per 10,000 population ⁽¹²⁾	50 businesses per 10,000 pop		
6 -Social disadvantage	Have no areas within 20% of most deprived in England	6 areas in 20% most deprived (2007) - National Rank of 153 out of 354 Councils	11 lower layer super output areas (out of 67 LSOAs in the District) in the most deprived 20% nationally (13)	6 areas in 20% most deprived	0 areas in 20% most deprived	
	District's national ranking	142 (out of 326 at 2007)	126 (out of 326)			
	District's ranking in Kent	5 (out of 12 at 2007)	5 (out of 12)			
7 - Improve residents' skills levels towards the County average	Percentage of working age residents with no qualifications	15.1% (2006)	6.1% in 2015 No information available for 2016(14)		25% over the regional average	
	Percentage of working age residents with NVQ level 4 or higher	15.4% (2006)	32.9% <mark>(15)</mark>		25% less than regional average	
8 - Improve ease of travel and encourage	HS1 train service in operation	No HS1 service at 2006	Service in operation from Dover Priory Railway Station (Dec 2009).			

Objective	Measurement	Base Figure	Latest Data	2016 Target	2026 Target	Comments
walking, cycling and use of public transport			HS1 extended to Deal, Sandwich and Martin Mill.			
	Western Docks T2 in operation	Preparatory Stage	Dover Harbour Board has begun to implement its consent under a Harbour Revision Order for new facilities at the Western Docks through its Western Docks Revival project.		Operational	
	Increase sustainable commuting	Rail - 2%, Bus - 4%, Cycle - 3%, Foot - 12% (2001 Census)	Rail - 2.3%, Bus - 2.3%, Cycle - 1.3%, Foot - 7.7%(16)		2% increase in all modes	
9 - Improve green infrastructure network	Improve condition Expand network	See Figure 2.4 of the Core Strategy	The Green Infrastructure Strategy and Action Plan is currently being updated.		Implement proposals as shown on Figure 3.7 of the Core Strategy	
10 - Make better use of historic assets	Number of visitors to Dover Castle	280,000	333,289 ⁽¹⁷⁾			
11 - More efficient use of natural resources	Average domestic water consumption	160 litres per person per day	150 litres per day ⁽¹⁸⁾		120 litres per person per day	

Objective	Measurement	Base Figure	Latest Data	2016 Target	2026 Target Comments	Comments
	Average domestic electricity 4,164 kWh per person consumption		3,844 kWh per person (19)			
	Average domestic gas consumption	16,615 kWh per person	12,234 kWh per person (20)			
12 - Infrastructure provision	Provision of infrastructure identified in table 3.3 of the Core Strategy	Progress report given in Chapter 10.	Chapter 10.		All identified infrastructure delivered	
Key:						
Green = On track	×					
Amber = Work ongoing	ngoing					
Red = Area of co	Red = Area of concern to be closely monitored	p				

ONS Sub national population projections June 2016 ONS Sub national population projections June 2016 RNAS KCC 2007

Retail Study Update, 2012 Retail Study Update, 2012 HFR, DCLG

HFR DCLG 2016 HFR DCLG 2016

Housing Flow Reconciliation Form 2016/17 NOMIS 15

NOMIS Labour market statistics 16 DDC State of the District Report 2015

English IMD 2015.

Census, 2011 Nomis 2016

Association of Leading Visitor Attractions, 2016 Kent State of the Environment Report 2015

Z

Z

>

Z

Z

Z

Z

Z

Z

Z

Z

Train > > Z > > > > > > > Area/Outdoor Recreation Children's Area (1) Z > Z Z \succ > > > > > > Play Community **Facilities** Z > > Z Z > > Z Z Z Z **Primary** School Z > > > Z > > > > Z Church > > > > Z > > > > > > **Facilities** Medical Z Z > > Z Z > > Z Z Z **Vage** Hall > > > > > Z > > House/Cafe **Public** Z > > > > > > > > > Shop > Z Z Z > > > > Z > > Office Post Z > > Z Z > > > Z Z Z Hougham Without Great Mongeham Goodnestone (4) **Parish Council** Capel-le-ferne Eythorne (3) Denton with Wootton (2) Aylesham Alkham Guston Eastry Ash

Appendix 2 Settlement Hierarchy

Parish Council	Post Office	Shop	Public House/Cafe	Vage Hall	Medical Facilities	Church	Primary School	Other Community Facilities	Children's Play Area/Outdoor Recreation Area ⁽¹⁾	Bus	Train
Langdon parish ⁽⁵⁾	>	z	>	>	z	>	>	z	>	>	>
											(9)
Lydden	z	z	>	>	>	>	>	z	>	>	z
Nonington	z	z	>	>	z	>	>	Z	>	>	z
Northbourne ⁽⁷⁾	z	z	>	>	z	>	>	Z	>	>	z
Preston ⁽⁸⁾	z	>	>	>	z	>	>	Z	>	>	z
Ringwould with Kingsdown	>	>	>-	>	z	>	>	>	>	>	z
Ripple	z	z	>	>	z	>	>	Z	Z	>	z
Shepherdswell with Coldred	>	>	>	>	>	>	>	Z	>	>	(6) Y
St Margarets at Cliffe	>	>	>	>	>	>	>	>	>	>	z

Parish Council	Post Office	Shop	Shop Public House/Cafe	Vage Hall	Medical Facilities	Church	Primary School	Other Community Facilities	Children's Play Area/Outdoor Recreation Area ⁽¹⁾	Bus	Train
Staple ⁽¹⁰⁾	z	Z	>	>	z	>	Z	Z	>-	Y (11)	Z
Stourmouth	Z	Z	\	Z	Z	z	Z	Z	Z	>	z
Sutton (12)	Z	Z	Z	>	Z	Z	Z	Z	Z	>	z
Tilmanstone	Z	Z	>	>	Z	>	Z	Z	>	>	Z
Wingham ⁽¹³⁾	>	\	\	\	Υ	\	\	>	>	>	z
Woodnesborough	Z	z	Z	\	Z	>	Z	Z	>	>	Z
Worth (14)	z	z	>	>	z	>	>	>	>-	>	z

Not recorded under previous survey

Details not recorded previously

Including Elvington Including the settlement of Chillenden Including East Langdon, Martin Mill, West Langdon, Martin

Rail service at Martin Mill Including Elmstone and Finglesham Including Elmstone rail service at Shepherdswell including Barnsole bus service at Staple Including Little Mongeham, Ashley and East Studdal Including Wingham Green Including Sandwich Bay

The characters in red are indicative of where change has occurred in the District's settlements during the monitoring year. For further details on these changes please see the Retail Services and Facilities chapter of this report. 2.1

Delivery of Housing Allocations

three Delivery of Housing Allocations

Appendix 3 Delivery of Housing Allocations

Figure 3.1 Delivery of Housing Allocations

Γ	stnammo2 gnised9	9 2 2	, 2 s 2 . 2	_ Bu u	و م	8 6	£ & 3	8 -	8 , 8	n n 2 8	Γ
		The HCA have been constanted bour his site and confirm that they have appointed WYG to revestigate the utilities and will be undertailed material barring on the site in order tof as illease the submission of a planning submission of a planning submission submission of a planning submission of a planning submission subm	A planning application for Phase 2 has been stemitized than not yet determined for 1150. The remainder of the Sieh has been phased at a conservative level given the sie of the strategic site of the strategic.	This site is a strategic illicoster in the adopted coe Strategy and the op- count is currently working on a Area Action Plan to ning Krward development on this site. The timetable for this is included in the countly, US.	This is strategic allocation in the adopted Core Strategy. The phasing is reflective of the anticipated timetable fo this site.	Phasing assumptions made following consultation with the Council's Estate Valuation Manager	pdate from planning agent nn03.11.17 stating that harning application is to be ubmitted early in the new ear	mail confirmation of hasing received from the oundl's Estate Valuation tanager 15/16	This is site has been phased outside of the SYHLS asis dependant on a decision of rationalisation of the TA Centre (nationwide).	This site has been phased outside of the 5 k proticd as it covers a number of sites and this moment in time whilst there has been development in the Coombe Valley this is unlikely to come forward in the 5 kr	Email confirmation of
H	strammo	1		Co all T	4444	Y the D. P.	20445	K Co P	4 2 4 2 2		w c
		en application for 64 dwellings has	4 applications have been granted on this site at present for a total of 1,324 that low which 1,88 have reserved matters approval.				Pre application 16/00175 submitted			Applicators have been submitted or troated of 28 units, 41 of which have tall permission.	This site is owned by the HCA who are
F	eEOS bnoyad basedq stinu to oV	₹ 8	4 4 a grant man 3584 ms				£ 5			2 4 3	£:
ŀ	6E/8E0Z Buiseq		88								_
H	8E/LEOZ Buisey		95								
H	7E/9E0Z gnizede		9.								
H	9E/SE0Z Buiseye		93								
H	25/AEOS gniserie		8								
H	4E\EEOS gnisede		8								
H	EE/ZEOZ Buiseya		8								
H	ZE/TEOZ Buiseya		93								
H	1E/0E0Z Buisequ	38	8			ļ					
H	0E/6Z0Z Buisequ	8	8			ļ					
H	6Z/8Z0Z Buiseqe	8	8			ļ					
H	8Z/LZOZ Bujseye	8	8		8					38	
ļ.	75/9202 gnised	8	8		8					8	
= Year	9Z/SZOZ Bujseye	8	8	8	8					8	H
Phasing of the remainder of the allocation 2017/18 = Year 1	SZ/pZOZ Buiseye	8	9	8	8					98	
ion 20	as/ESOS gniseds	8	8	8	92			9		8	
allocat	EZ/ZZOZ Buiseya	8	8	8					9	8	
of the	ZZ/TZOZ Buiseye			8							
inder	TZ/0Z0Z Suiseye			8		15	15				
erema	0Z/6T0Z Buisequ						ő				
g of th	61/8102 Suiseye										
Phasin	81/L102 gnizerle										
Г	ateb of anoidalqmo.	۰	16	۰	۰	۰	۰	0	۰	71	
Т	Total allocation remaining without observation remaining without	436	4434	8	8	15	32	91	9	189	
H	noissimneq badnerg stinu leto?	2	1316	0	0	0	0	۰	0	261	
-	fotal allocated units	8	5750 1	8	8	15	2	9	9	84	
		w1	25							4	
	- D so bneJ begoleved ylzuolose G - D Greenfield	10	o	ğ	ZQ.	109	ğ	9	ĮŽ	ž	
Г	amen / aboo breW										
		Guston	PIRAMA	Town & Pier	Priory	Town & Pier			S: Radigunds	85	
١	3 nicthing	342390	34660	340941	M1818	341243	344077	343835	342275	342037	
H	gnitzea Ac	632341	630130	631846	631797	631829			631031		
L	ease ags uogeogiddy	99			8						_
L		12.50	309.00	12.20	5.30	0.28	1.13	0.43	0.33	10.31	
l	Planning application No	9	110 017							111	
L	SESPERATOR	15/00260	10,01011 13,00607 10,01010 15,00878							12,00111 09,01187 13,00261	
	toomolitai										
L	PERIODS	Dover	Dover	Dover	Bo ver	Dover	8	Dover	Bo wer	Dover	L
	szavba kizzo ⁴	999				Park	anor View Nurserv, Lower Bood, Terrode Ewell	speed to the former Melbourne County Primary School	mmer TA Gentre, London Road,		
vation		omaught Bara	Aitfeld	ove Watefront	lidTown	Ibary Race Car Park	fanor View Nur	discent to the	ormer TA Centr	oom be Valley	

Draw 1 of

three Delivery of Housing Allocations

	mation			H			Ħ	H	Phas	ing of th.	e remain de	er of the alloc	÷.	on 2017/18 = Year	*Year1	Ħ	Н	I	Н	Ц	I	H	H					
December Color C	тондре десо.	317-2171-0173-0	oW notherstigge gainmelf	ease alts notification site area	Sinktron Ri Binktron Ri Water Code / name	piaquaas	noizzimneq beaneng zainu leto	tuodžiw gninisman nožisobils listo noizzimag gninnski	ateb of anoitaliqmo. 81\7105 gailserfi		02/6105 gniserf	ZZ/ZZOZ Bulsey	FS/S202 gnizeri	SZ/AZOZ gnizañ	52/2505 gnised 75/3505 gnised	8Z/ZZOZ Suiseų	ez/8zoz goisedi	15/0502 Suisey	SE\1EOS gniserf	8E/ZEOZ Sujsey,		9E/SEOZ Buisey	₹5/3E0Z gnised•	6E/8E0Z Bujseq.	6EOZ bnoyed beseriq zálnu to ok		Tubus.	stoammo2 soised
The control of the	land off Durwdin Drive	Bover			143130 8	i ić		***	۰															4			Email confirmation of phasing received from the Council's Estate Valuation Manager 15/16	of the
December Lange L	Land off Wycherley Crescent	Dover			343808	9	9	9	۰		9																Email confirmation of phasing received from the Council's Estate Valuation Manager 15/16	age of
Column C	Westmount College, To Reston e Road	Dove			341383	. 104		8			st	38	35 15														Email confirmation or phasing received from Council's Estate Value Manager 15/16	n the
A Dail Dai	Saloo Engineering 126 Mongeham Road	Deal		1.05 635	151819	30	0	98	۰		15 21																Email confirmation o phasing received 04/07/2017	L
Second Continues of the continues of t	and to the rear of 133-147 Si Richard's Road	200		134 636	151010	9	9	9	۰	a	20		-												Application (17/00312	n received for 33 dwellings 0 - not vet determined	Email confirmation o phasing received 04/07/2017	
Control Cont	to a fact is not and south of Woodenshooms Road	Surdaich		00	257447	2	9	130	۰	8	9														Pre applica	ation advice sought 04/04/1	Developer has been constacted on 03.11.17 and has confirmed the planning app has been submitted and subject to approval early faure are fairned on the reacher figures are there or there are there has been submitted.	7 and noting sed and anh are
1	and adj Sandwich Technology School, Deal Road	Sandwich			57121	9	9.	8	0		15	5 15	15 15							H		1					Email confirmation or phasing received 04/07/2017	
Columb Note Section Columb Note Colu	and at Onequer lane, Molland Lea, Ach	Ach			28306	o	0	٥	۰		0	٥	0												Resolution application	to Grant an outline n for 90 dwellings	Email confirmation o phasing received 04/07/2017	L
A	and between Cherry Garden Lane and 79 Sandwich Road, Joh	Ach			158316	5 104	0	8	۰		10 20	20	20 20	10													Email confirmation o phasing received 05/07/2017	
Mail	omer Council Yard, Molland Lea	Ash			158825	POL	0	15	0				8														Email confirmation of phasing received 15/16 from the Council's Estate Valuation Manager	16 from
Comparison Law Comp	77-99 Sandwich Road, Ash sailten Farm, Guilten	Ash	Ì			104	00	00	00	1			+	1	+	1	+	1	+	I	1	\dagger	+	Ī	Amendmer	nt to settlement confines in to settlement confines		
Complete Free 1.50	apel le ferne	Capel le Ferne			139470	5 0	2 0	7			2		H		H		H	П		H		H					Email confirmation of phasing received 07/0	71/10
Data 1.0 (a) 1.0 (and between 107 & 127 Capel Street, Capel	Capel le Ferne		1.50 624		9	0	9	۰		10 15														Resolution application	i to Grant an outline infor 41 dwellings	Email confirmation o phasing received 05/07/2017	
Date	arbu Court Same, Eastry	Bastry			154935	9 0	0 0	SS	00		15 20		4		+		\dashv	1	\dashv	Ŧ	1	+			a wood	or to carifornand condings	Email confirmation of phasing received 15/05/17	26/17
Early Earl	astry Hospital, Eastry	Eastry			154561		9	8	۰		10 20		30									1					Email confirmation o phasing received 05/07/2017	L
	he Old Chalk Pit, Heronden Road, Eastry	Bastry		0.68 630	2129 E4417 Eastry		0	07	0		10		H		H		H		H	H		H					Email confirmation of phasing received 05/10/16	10/16
Strategies CM 61558 STO 61559 ST		Altem		5	A 1000 1777CC	2																				Commission of the Commission o	This site is allocated under policy IA32 in the IAID. At the time of putting forward the site in the IAID the owner site confirmed their intervention to bring forward.	Inder I.P. At eward ie Itheir
Park	and off Mill Lane, Shepherdowell and to the south of Stocke Back	Shepherdowell	1		147958 E	9 8	0 0	01 0	00			10	-		-		+	1	+	I	1	+	-		Amendme	to settlement confines	the site for developm	Tue.
Bastista (2012) 1992 Control (2012) 1992	and Studdal Numery, East Studdal	East Studdal			149771 E	100	9	8			35																Email confirmation of phasing received 10/07/2017	_
Washington and the second and the se	conestend lane	East Studdal		0.14 631	1625 349532 Eastry	g	0	0	0																Amendme pre applica for 2 semi-	nt to settlement confines- stion advice sought 04/08/1 detached dwellings		

Page 2 of 3

three Delivery of Housing Allocations

mation								H	Phasing	Phasing of the remain der of the allocation 2017/18 = Year 1	in der of the	e allocation	1 2017/18 = 1	Year 1	H										ш
закорог (РТО)	Settlement	oM noiteatiqqe gninneli	eene atis noitealiqqA	gnidzeo Riz	Succepting Services and code (name	PDL - Previously Developed Land or G - Greenfield	cation battering the street of	tuoritiw gninismon noitsoille leto? noitstimog gninnelq	ateb of snothletons to date 81/7105 gniseni	et/atos anizede os/etos anizede	ZZ/TZOZ Bujsequ	ES\SSOS gnised9	25/4505 gnized9	TS/ASOS gnised	85/7505 gnised9 e5/8505 gnised9	DE/ESOS Brised	SE\TEOS gnisent	#E\EEOX gnised9	2E/4E0S gnised9 3E/2E0S gnised9	7E/aEOS gnised	6E/8E0Z Suiseul	6EDZ puokad baseiką silnu ilo oV	Sinammo		
Sweetzriar Lane, Elviegton	Bvington		1.84 62	628114 1505	150525 Exthorme/Shepherd swell	9	0 05	8	۰	SZ	25													Email confirmation of phasing received 15/16 from the Council's Estate Valuation Manager	Q.
								3																This site has been phased	2
Land against to nomestee, symptom	Eythome		0.03 672001	8833 3490	ASSOL / Eymorney Shepmer dowell	9 6	0 0	9				er er		1	1	1	+		1	+	1	Assertation as a seal force of the seal force of	and southern	outside of the 5 year period.	В
land adjacent to 2 Sheoherdswell Rd Futhorne	Pulhome		0.31 62	627908 1495	149530 Eyitoring arepiretoswell 149581 Eurhorne/Shenherd swell	9 6	0 0					}	l	1	1	-	+	ļ	ļ	t	İ	Amendment to settlement confines	out confines		
and adjusted to the second sec	2000		****		SALE STREET, STREET, STREET	,	0	,				1		ļ	ļ			l	-	ł	ļ		2	final confirmation of	ı
Land at Northbourne Road, Great Mongeham	Great Mongeham		0.46 63	634347 1515	151575 Morgeham	9	10 0	10	0	9	8											Application submitted for 12 dwellings phasing received (16,00086) - not yet determined 14,007/2017	or 12 dwellings ermined	phasing received 14/07/2017	
Great Mongeham Farm, Chery Lane	Great Mongeham		0.35 634666		35.258 Mongeham	ø	•	0														Amendament to settlement confines - Application for conversion of 2 agricultural buildings and 2 new dwellings (13/00157 - granted outside of this monitoring period)	ent confines - on of 2 d 2 new anted outside d)		
Mongeham Farm, Mongeham Rd	Great Mongeham		0.23 63	635068 1515	151501 Mongeham	9	0	0	0			L		L								Amendment to settlement confines	ent confines		
Land between Innisfree and Glen Lodge, Glen Road, Kingsdown	Kingsdown		0.00	637177 1486	148634 Pinewould	ø	0	0														Amendment to settlement confines- application received for 1 dwelling (17/00564) - not vet determined	nt confines - 1 dwelling ermined		
Prima Windows, Easole Street, Nonington	Nonington		1.13 62	626333 1521	352171 Aylesham	PDL	35 0	35	0		20	15										Pre-application advice sought 02/06/17 Confirmation of phasing - PE/13/00107	54ght 02/06/17	Confirmation of phasi received 06/07/2017	20
Land at Lymbon, Mill Lane	Nonington		0.28 62	626260 1520	152071 Aylesham	9	0	0	0			L		L								Amendment to settlement confines	ent confines		
					Totals		8264 1782 6482		84 0	184 0 33 240 361 264 325 275 205 200 150 159 100 100 86 50 50 50 50	361 264	325 275	5 205 20	150 1	100 100	100 86	50 5	05 0	50 50	50 50 50	0 50 3584	3584			

ge3 of

Appendix 4 Extant Planning Permissions

Figure 4.1 Extant Planning Permission

\$1000000	Arrently 15 units us build out on his site has been all one despite the act that the food defence	This side has been pleused out of the 5 yr period as the remaining. 26 units fluid the developer no longer wants to pursue. Anne application for 30 devel legs has been received but not yet.		nerk complete	The remainder of the hybrid planning application has been provided as a previous as Glitchest. Here is are currently on a la.			.asrecorded in LIP Misuray - ru imendment to male, site : orgiste			let gan 0 - narow 2 from total hasing figure (n SYMLS)	in LR IS savey - re imale		Probleg assure pictors reflect current build out rates which the developer withes to realism. There are no infrastructure constraints to this build out rate	70		1 therefore remove assing (not in SPHLS	Total net gain 1 tharefore remove 1 from speal ghasing (not in 99415						Total not gain I Disrefore remove Thom botal phasing (not in 30HIS	fotal net gain 1 therefore remove I from total phasing (not in 9M15					
	reerby 15 u is stehas be a stehas be in	in ste has to e 5 yr perioc units (lass) yeer wants t glication for en received		welcoment	e renainde irring appli ased over t forest Horse e.			s recorded nendment to replete			it gain 0 - na asing figure	nerdrank to		mone acourt ment builds weloper wild sere are no is na valent to	o now built out		Total net gain 1 thaneford Lifron total phasing (not	tal net gain York bital ph						for tet ga-	tal net gain non tetal ph					
where content some so on	3528	E 6 8 8 8 8		ď	68835			3 5 8			2 6	9 6		£38£8	- 5		27	To			1	1			2 1	Ħ			Ħ	
6E/SECE RUSSING									ļ.							F							Ħ	#	E			E	Ħ	
TE\SEDE SPIRMS						E	Ш		ŧ					9.							1	1	t	#		Ħ				
SE/MOS British							Ħ		H	Н	Н	-		8		H			Н		$^{+}$	$^{+}$	$^{+}$	+		H		+	Н	H
PE/EECE RUNNING EE/EECE RUNNING				+			Н		+		Н	_		8		H					-		H	7		H	\equiv			
ZE/TEDZ SURRY,							Ш		1					8							1			#		П	I			
OE/GEDE BURNING							+		+			+		8		\vdash					+		Ш	+	H	Н	\dashv	\vdash	₩	+
6Z/SZOZ Bujawą,									1					9										#	F	П	=			
CC/9202 Buyunu	=								ı					8										1						
SE/SEDE BURNING SE/SEDE BURNING			-	+		H	+		+	Н	Н	-		8		H					_	+	+	+		Н	-	-		\blacksquare
er/ror Buses							П		1					9						1				4 4	_					
CC/120C Pursue														9								T								
TZ/OZOZ Suyunqi OZ/6TOZ Suyunqi	9 9			-			\blacksquare		+			_		8							+	+	+	4		3				
61/8102 Represent	2			7	20		Ш															1				13				
((T nmulo2 sulq 2 nmulo3) noisburners	9 5	ž	9 3	. 0	8-	-		٥	= 0	-	**	٥	0	ě.	٥	e -	~	~	٥	1	-		2	4 4	-	3.6	~	•	-	0
otal estant units (is No of units remaining on application which are either not started or under										L		0					ļ.			0			Ų.	00	L.	L				
annu la yearne aff grind teal affin to de			0 0	0 8	010	0	0 0	-	0 1	30	0	=	-	-	_	0 0			PN .	0	0	00	0	00		0	0		0	
éo of units under construction	-	-	7 0		8-	H	-		-			0	۰				-		٥		-	8		-	F	F				0 0
bathata son affina to ci		8 26	9 8	2 0	90	-		0	1 1	2 0	0	0	0	78	0	2 .	~	~	2	1	I	10	2	7 7	-	75	- 0	0		0 0
nungle or use ground on application (le Column P minus				0 0	00	0	00	-	0		P4	-	٥	- 5	n o	0 0		-	٥	٥	٥	00			L.					
to of units permitted on application (gross) so of units lost on application through demolition or	ē	8	4 8	~ 8	9-	#	4		1	2		=		9	8	.		~	~		4	-	4		-	22			4	- 2
bleifnees2 - 2 to bras! begolves0 y/suolver9 - 32*	. 8	Ę.	g g	D D	g o	o	. É	ğ		ď	g	Ŋ,	g				ğ	NO.	o	9		g o	Ø	g ,	ğ	g	g s	g g	g :	g g
Ward code / name	1			pane	-	7.		2	Mory						ug								pans				.	ş		
				- Sagared	10	un Egyp Ermi	Ш	t Mirgaret's at Offi	0 E V 1 S O	-6	-6				liddle Deal & Shidden		au.					utte Sour/Ashone	papped			-6		8.894		
	3	okra	Wake er Coun & Pier	Morne/	Radgan dder/Tre	odervTe	Methed vorts Deal	Mergare	SANG.	Referred	Andgerds	18.85	orth Deal	heben	idde Dei	ahra	pd le fe	ahra	ahra	ndeich	Vahra	tte Sour	thorne?	harra	мфиф	Ridginds	orth Dea	orn Deal	, an	own & Pier
Buldhon Si	1 1	\$1636 W	1517@ M		42200 54	66629.13		164785		425 55	142332	S0640 N	STZ	- Anna		V 200021	-	W 08131	1501T/W	57170	1 4564T W	20100	32969	15113D A	888	- 15	23700 M	15225 W		139931
Supera gr		879	630001	637606 1	03000 14380	18881	630199 144808 633603 153267	2000	1697	0777	63.0063	2800	33.543	3822		00200	900	0.00	636779 3	63877 1	1 2000	62805 158497Uri	1662	637000			63360			610033
(eq) was (up)		3	227 62	3 117	810	200	000	900	9 900	214	100	950	90	8	7.3	3 50	3	8	012 63	900	110	300	59 59 0	200	100	976	90	8 S	3 1	20 00
Inches for all with order		, i				10	- 11					ó						_	_		1		Ш	Ţ						6 -
agep Audo		8	7 00	14 810	100	14 50	20/04/2016 Ft. 20/07/2016 Ft.	140	14 10	13 520	1/20	015 Ft	1,000	<u> </u>	1/20	13 50	1 6	74900	0.00	ONE	ONSTRA	036 FL	1,550	OSFL OSFL	0.06 PE/V		1/2	1 1	ONDER	1 J
	10,027	24,05/2	27/00/2000	12/05/2	2/62/02	17/03/2	20,004/2	2/11/10	2/21/20	09/02/2	22/02/205	04/09/2	09/10/2	06/11/2	13/11/201	06/03/2	11,04/2	802/90/08	13/05/2010	13/05/2	24,06,201	18/07/2016 F	2/90/10	25,09/2016	25,0972	04/10/20x	2/01/20	14/11/2	14/11/2	16/11/2016
Section date	773004	6,72006	2,00,2007	0102/50/0	0,72010	6/2011	2004/2011	0/2011	1102/2	0/2012	1102/20/20	9/2012	0/2012	1/2012	1/2012	0,72013	M/2013	4/2013	3/05/2013	6/2013	24,06/2013	B,07/2013	1102/8	2,09,2013	W2013	06/10/2013	0,2011	172013	1/2013	K/11/2013
uogądyzea	2	- A		_	. 8	V/1	. 11	'n	780	90		80	ò	- 8	à	100	n n	×		DΛ	N D	200	/x0		- 2		6	4 3		
	to kiend a dewkoperent compring 200 files and house with garages, parking and the second compression of the second product correct the Small and all the emproy at comic to kindwith house the Late and parking the and an emproy at comic to kindwith house the second control of the house of the Late of the Late of the Late of the Late of the Copen notes.	Dunge of use and entition of silton, develing Ind. Stanfordate unkin, ben browy skilton sugary which age after yearly extend planning, to be to the stanford purpose and the stanford sugary to be about the special sugary of the stanford sugary and servers is garben.	antielle of took doubt of bills and the receion of 2 deal diegal to the meat freed wing antielle der celebrand on bills guid and on receion of a detail-bellad dieg recoporates I.1 to ne staken all flus and exection of a consistence deal legal receion deal receion and on a verbial are cesso (sel altreg public house to be dere delived).		ed use devel geneet (now holds not through our priving betaked proposals now and 10 to 12	rredion of a datached dwelding and construction of a white dar access the construction of the construction					ous tron		Dange of used ground and bit flooring an externel Receive the total partite reader of or and contributed flat is secret flooring the except on of an entire item and start with handels, in external its wift and a detached grange on altre grange to be derived dread as or altered dreaders.	application - Il) Outlitre application for a residential devel opmert of up to 1210 81s	grade Syde	credion of he obstached due they and contruction of a velicities as a better fond or de habitation duest by and as out as out parking and smet on of a deladred processing on the contraction of the second as out they are a deladred to the contraction of the contraction of the second as a sec	mps of use and convention to 2 dwellings. Erect on of horiz and near domes not make the form of the conservation and near conservation (easi the conservation) and segon to be developed on and oreation of access and parking.	betweet of glanning permission DDA/RN/DD3B for consension of find and second floor to be between flux and two bathroom mass or alto	erel ors to	slangs of use and conversion to obest the, erection of a triple storery actors on, the control of disport to office, as or labor external distrations and construction of tribled at access.	reveal of glarving permiss on DOM/LQ/DO238 for the erection of a detached develing rines of use and conversion to titule residential develing associated as contribute and			hange of use and convex lon of at nije ne kidnetid dwelling to be oself contained flats rection of a distulted dwelling, creation of access, palving and associated works.	Boranc	Buryad.	fred on of a databad building incorporating two flats, with storecoorcurater for cycles and allowed by coolers and alematices to approved parking layou. By place 6 of aleman permission practed under IDAVI (IXXVIII).	Latering or use and conversion of the thoric to be a first bookle garage and associated worsh for enabling building to form dwelling oversion of bookle garage and associated worsh formerfold plans - Ind unfing the incorporation of historic root to garage and a bit of wall to require an abiting garan.	on of a data dred dwelling and construction of a whicular across venion of assizing baild ng to a single residential dwelling incorporating a enatory asters for, encet on of two side dome er nod extensions and exect on of	e as rend on of two obstached but bings i nonyonaling 12 fluts, offices and conmunit hings irres, smoothand on parting and binds spinglest sing build right be derived hind;
	age, par designed d designed designed designed designed designed designed designed d	unititi ti armacy: with asso ight of ac	the rear is ander on the p	os, ndates	pletaled Zaurant b coss and ed numin regime or	oess (stee		6	5500	inedfae	sú dertí ál dwellings (gol sting sí ngle stony)		Cless DI ne erecti detache	owerk of	con of 200 residents if dwelfings, formation of velt outer access off halfs & code, and formation of Scholar New Road, off it is pedestration metaly de averals between the after and Stod don Outsch and associated partiering origing and infrastructure.	races	rear dor Ang corse	frit and	storey est	yatess	fa detad			sectors sociated	ofgrown	datedea	layer fo	duced in	oess eporating ens and es	nd common
	cuith ga ctrg to f pether sel	fordale fretal pl bygethe ufing of n	dings to sent a fu	141 hous	cufelver regarda reis, 80 t andeze landeze cular aco	sicular ac sicular ac	9.0	ion of a detached dwelling (oxizing dwelling to be denicibed	M APON	sefrons	or Boll sto		eray (Dis perath (lidevido	der acces de peder lassociato	o pue il	Fort and ory (eals) Mrg.	puosu	aga u Koa	gle store dons and	nedion o		593	off of the Control	en pod	sugas	oth tore dparking	dudre dudre d	stoder at ding trace featernic	drigto l
	nd house succome state, by rhs and by	fnd. 362 Melonan r space; g. 8 ne-ro	rof 2 da rro.resi vehicula	Futhers (Flats are	of use) o fices (B1) ing, partil abentials roce and not with	nofavel nofavel	rtist due	# to be	nogani	fairing?	Dugano I	ı	or, togeth maliith si od afteral	residents	of vehica load, off a surch and	ation of a	ectonol orsewal	for coru	tonofts	on d'se rel d'ens	for the e		radpar	al duelli ess, park	forchin	Sacra sec	aprove	building plans - in positing	nof a ver resist dus mer no	g12 flats
	O3 Flats a road lay, duaruit t sinage wo	heelings thregono as 81 floo indicapin	e eredio rating 1.	ancton o	d charge al (A1) of lands cap to 265 res to 265 res retructio	retruction retruction	te reside	g dwell	retrudic	adrig cor parting a	ea derba		Stoars, scordflor i,an este lass oxist	ionfora	en New F yolden G	dcors tr.	ardrear of acces	90000	and arec	rg, ered tod ester	SCOOLS Freiders		pos su q	on of acc	2900/01	of wetter	ations to W/Oxyon	f existing rearded to replace	retruction gle reside to side do	orporatir
	rprising 3 weestate volunith in ig and dri	f. Sino. c Slavy top STIN ² Cla yarrel, b	ts and the building ig troorpa nd constr	and cond imanity of	r build an units, reta en spalos, t) for up 1 out, scale out, scale	opue su opue su opue su	toasin	(Selazi)	opue llu	ached to sociated	totwor	Bulle	Instition of flat at so handrail shedjand	applan	nefings, f of Shold ate and 9 e	d Ings an	sto2 dan stersion forestion	(WCC)	dwelling	nto dues e, ass ocia	WCD up	,	g logs w	nof single	cn DD/// dwelling	ancton striked)	and at a	werston werston works (i)	go asin go asin fon of tu	drestre
	nerk con nyof a ne ns to Sa ndszapir	of rearching and reade 12 find pla	pto 2 flu esisting idtout di idlings a	wetings pry, con r parking	ent (new idential VB ft, op A 2 3 & o Liber (las id dwell	id dwell	ction)	ed dwell	(qqnet	gs, a det is and as	graverio of laberth	ment du	und and contained directly e denoil	oppo (c	word de y access een the advictor	dyeddu	mento eyside e hed) an	permiss A and tw	e s Errey	tto ofic	permissi	to duet	фефф	ones to	applic at a derti at	ngs, con-	scootes scootes granted	and one	g buddin lon, and	partings
	develops eto by se percy acc und rg, h	use and e geny indi dings to p and space	use of shi relition of drooms di drooms di dished)	age to 2 or a CP s ur	devilope or 14 rec y hub (0 phases 1 other ma a detach	a dead	r constr.	beath a	prape.	5 dwelle n of acc	of use and convensor on to be denotabled).	a replac	rege of use of ground and text tooks to a nuseway like any albor of one set contained that at accord thou, together wa small error pard staff resets the brackeds, an external IE shift or string garage to be derned through ass or lated at terrations.	- Washin-	ction of 20 residental develops, for adjuncterrangency access of Sholden provements between the size and 90 obsoping and infrastructure.	a dead	use and c he otro te dere of	gauch gand	and 15	use and o of carpo corss	planning properties	a detail	pa o qua	a dead	planning pringle o	Adres to	a detach creobility smittal cr	age and a	a detach rof estats ry extens	tared car
	exidential coess free sthermen schaffig b	hange of octors su toey buil arking, o tenorial	hange of artial den redion of o, two be o be deru	harge of redion of flastnuts	shed use chase 1) f copos do copos do co copos do copos do copos do copos do copos do copos do copos do copos do copos do copos do copos do copos do copos do copos do copos d	redion of redion of	ndisund hange of	redionol	redion of redion of	red I on of 5 dwellings, a detached building containing 7 self contained flats, oretruction of access and associated parking and landscaping.	hange of atersion	rection of	narge of reation of atomalra switzing go	ybidapp	redion of oad) and sprovers ands capin	redion of redion of	hange of atoms lone anage to b	enemal of a sone be	unbers 9	narege of ornersi or ehiod ar a	anewal of	nds capin	fred) on of he o deladred duridings with a sool ated garages	hange of redion of	enewal of nut floor t	rediono	redion of rid electri larving p	redionol ouble gar itchedro	orversion orservato	redion of rea, assoc
\$19 mailto	4 4 9 2 3	06248	0 4 5 5 5	0.6	237813		2 0	5	00	0.0	0.6	٥	0088	I 0	5 2 2 2		2	e 2	9 6	0 0 9			Ш	-04		0.5	2 4 5 5	2000	200	10.4
	in the second	2	pa cope	hveton	OME	OAK	ANO PO	Margarets	Pa Pa	OWN	OME	73	2	Wednes	holden	2 1	pellefer	2	10	rodelch	75	Sarda ich Sadry	Attense	na pa	code ich	OME	21	2 2	ONE	DOM:
stauppe jetro		š	0 8	a o	ăă		o ő	×	oó	ó	ő	ő	6		5		- 3	ě	ő	3	ó	33		0 0	2	ő	_6	1 8		ő
															Vet of Bolden New Road, Bolden									*						
	and other														ew Road,									8,CT148			.			
	and an									low					holden R							9		30wr, De			.			CT179
	Notice Planting	5			3					ie Board, C					Wetofs	T14 BAD						V CT130		Se, tongs		D OLY	.		- (fe, Dove
	Sample	ed, w.e.	Valre		Temple E					lide, Lon					droch	Advect, C		36.35		T13.00V		CT32A		ton Pae		lowr, Cl				act Ayd
	a contract	Serveds Pa	d Road,	Deal	Dover 5 Street,	panci	Ш		Dogs	ard, East.		4 900		52	p 280 a	ington Parade, Wahren,	21/8	Dieso.	TIATOR	rdwich	Aver, De	Sandwid A Gore L	CTIS 4A	CTL& THL	8	by Road, I		CTIAN	-	MONT DE
	S Portug	ector)	rth Berra Tolles box	on n Street, Deal	ZOR HE, I	Temple	Whitele	garet's 8	ne foad	VartraY		Ded,CT1	CT146AC	ov wife	rich Road	etryton	eme, CTI8 Ti2	Wahre	or, Deal,	Post, St	Jones, We	eet, Ash,	Cyhome	er, Deal, hobre, 1	4 113	ra be Vall	TAKON	ane, Deal		Oldfob
	an Share	Eastern	M ON	ad Bang M/Grmo	WIR COL	Astersano	urt Road,	Road, 9. Mangaret's Bay	O Fobresh WI Road E	Car Sales alte, 9. Warfins Yand,	London Road, Dover	ene, Ellers Road, Deal, CT14 90	ad Dest.	arr Vil age Expersion.	t of Sanda lebbs	82 - 92 W	2pelle fe	House, 1 The Beach, Walner, Deal, CT14 TH	ad, Walra	r of RP-84, Dover Road, Sendwich, CT13.08	Land Adj, Hawledown, Wahrar, Dail	CA The 9 Theybeach	urchitt	Summer.	net Breet, Sandwich, CT13 905	cSte, Coo	Street Deal CTL46GA	ave Will L	Paver	& Access
	orthof 8	Barrads	s I & land adjoining Yorth Barrack Boad, Walme e of Yong Lear PH, Old Folles bone R oad, Aydiffe	A GIGT PO	nd Paper	wer, 15 V.	Whiches Court Boad, Whiffield Whitune, Deal	rwile R a	S Hersch	v Car Sale	London	dene, CLe	rhope No	All va	vorth Eas on New F	detween.	1 Sreet,	1,000	Station Road, Wahrer, Deal, CT16 7QR	ex of 80	s Land Ac	indirecting 5th The Breef, Ash, Sandwish, CTB 2AA and adjering 1 highestic Cettages, Gore Lang Eastry.	dory, O.	Jerpool Road, Warner, Deal, CTLA 7HL adjacent to Summerholms, 10s Mid Ington Pasade, Rongs	net Bree	ner Berwick Size, Coorribe Valley Road, Dower, CTD CEY	Tron Sire.	sorge va	don Road	Worshop Algainst La. North Cole Nobl. Deal, CTLE 19.2. 2 Gle Cottage & Acces, Old Folkestone Road, Ayd Fe, Dover,
multiply and paragraph	opos	York	No.14 She of	e pue	Buch to be said	Sunds	110.0	45 Gra	Ste a	forte	1808	Bonsk	41.920	Wesh	(Broto	und	3 Cape	Bark	9.55	Bernin	d Bow	anda	OND	Not ac	35 tec	rame	50	Chery	s tou	St Gl
Sn/y best nebrag sirit a		_	N .		3	e								ž.	- CM2							2		2	-	973				2 -
(ppn shekus (Not Saveted, UC, CP) s shis a "windfell" application (Y or N) s shis garden land y/h?		2 2	6 v N	2 A A O	99 8 A 8 A 90 90	e 2	> × ×	> A	A A A A	× ×	N X	2 2	2 > 9.	N N	N N N	2 3		2	* *	2 2	> >	N Y N	A A 50	2 2	20	N N 0.08	2 1	2 E	× 1	2 2 2 2 6 6
radem world NOTIFOLATOR currents (PC 2D) Liberauch 1945 (1970) (PC 10 Y) contact 1945 (1970)	2	2 3	1875 U.C. Y N 0008 U.C. Y N	22 OC V N	8 8 > 8 > 8 > 8 >	M	YOURS UC Y Y	6	N A AO 48	N . 20	N A OO SEE	N Y O 69	2 × 6	2 2 3	9 N N N N N N N N N N N N N N N N N N N	M A A A A A A A A A A A A A A A A A A A	- × ×	2 2	4 v v	79 NS Y N	7 × 24 000	N 7 20 20	V V 24	N Y N N	2 2	907 N N N 198	- X - X - X - X - X - X - X - X - X - X	2 2		2 2 2 2 6 6

-

	BOOK bronged behand glain to die behand per diebu bi die	Application built out			Net loss 2 therefore declust 2 from total phasing figure from 5 VHLS)	Net loss: 1 therefore distact 5 from total phasing figure (in 57%).	Cosrecorded in 14°Es savey - no intendry or to reale	-	Net gain 2 frerefore remove 1 from total phasing figure (in		18 unts erraining on the site have been phased in the first year as the developer is on site.	Net gain of 0 herefore remose 1. from the total phasing figure (in four o.			Net gan of 3 no amendment to make as complete and nothing to obuse	Net gan of 1 feerd on ration 1. from the total phasing figure (in SNLS).									This size has been phased outside of the 5 yr period as there is currently uncertainty on the skelvering of the site. The size is also; and of the site. The size is also; and of the bid. The size is also; and of the bid. It writer policy of the size is also; and of the bid. It will be the property of the size of the size is also; and of the size.	ay.			Las recorded in 1916 survey - alto complate nothing to phase			
	BE\\\ TEDS_grained*		l					Н												H		H				ŧ				11		Ħ
Ė	SEL/AEDS_general SEL/SEDS_general SEL/SEDS_general	1	H							Ħ								1	F	H	ŧ	Ħ	t	Ħ		ŧ		H	#			Ħ
Ė	9E/EEX Bussey,		l	F				H		Ħ				Н			#	1	F	Ħ	1	Ħ	t	Ħ		ŧ		Ħ	#	Ħ		Ħ
Ė	25/1502 Papers		ij.							H										Ħ		Ш		Ħ		#			#	H		Ħ
	OE/SZOZ Buyung		H														#			Ш		Ш		Ħ		±			╡			Ħ
L	RE\TSOS grinner	4								Ħ										H		Ш		Ħ		t		Ħ	▆			Н
	SE/SEDE BURNE																			Ш		Ш		H		±			▆			Н
	9E/EZOZ Burney,		H																	Ш		Ш		t		±			▆	Ш		Н
	EZ/EZDZ Bujneq				ą.																			H		300						
	DZ/SIDZ Bujney,	1		-						H			H	H			+	+		+	+	$^{+}$	+	H		۱		H	H	H		~
	RT/CIOX galendi QT/RIOX galendi		-				1	~		2	1.8	-	,	1 0		3	3	-	-	-	1		~	H		F	-	-		H	1	- 9
	otal estant until (le no or until remaining on application which are either not started or under construction (Column 5 plus Column T))						1	0 2	٥	-	38	-	1	1		~		-	٥	0 =		0 11	~	-		775	-	-	00	000	1	
	so of units lost during the survey (i.e. units femolished or change of use underway)		9		0.0		0 0	0 0	٥	40		0 0		0	٥	-	00	0	٥	00	٥	00	0 1	000	0	ľ	۰	٥	•		٥	0 0
	so of units under construction Inits completed during the survey year	200	90 0	0	0		1 1		9	0 0	1 71	- 0	0	00	0	0	0 0	0	0	9 0	0	0		0 0	0		0	0	80		0	0 0
	bathats fon stinu to ca	20		1 0	91		1 0	0 0	0	1 1	9		1 0	1 1	0	0	3 3	-	0	9	0	0 0	61			az '	-	_	0 -	000	1 1	1 9
ur	hange of use (gross) set number of units on application (te Column P minu				~-		0 1	0 ~	0			٠ .		0.0	-	-	00	۰	٥	88	0	0 0				1		٥		555	0	
	io of units, permitted on aplication (gross) o of units lost on acciliant abundances or		+		٥.	-		~ ~	4	-	230		-		•	~		-	-	-	-	#	01	Ħ	-	ZZZ	-	I	I		1	
-	emen / aboo breV biefeess O - O so bred begolessby businer? - 30'	- 8	٠. ٥	, g	g g		70.	, p	g.	g.,		0 8	, D	9	2	, a	900	0	ğ	ğ ğ	0	00	g,	8	Ď.	ź,		0	Ŋ,			, ď.
			59	share share	Medical	Stelden	Cashle Town & Pier	ole Coned		Shore	Striden	1	ACIF	thorne/Shapherdowell	auton flyss ValaBhinov	share	avideryTorigle Ewell Cardwidt	shere		shone		10			Share	1	Shore	the Cured	s Here	Eastry Restry Wilde Dest & Shidden		at CIFFe
		arteld	wer Harak	tte Sour/Mytere	arield	Adde Deal & Sho	ate wn & Pier	der/Terr gwodd	Adjurds	Little Bour/Nahbone Fast Buddal	debed	gword	A Merganet's at Office	home/Sh	arton Shr	te Sou/A	Men/Ters	tte Sou/Minore	Фиф	Little Bour/Mihbone Eastry	prondu	Tower Hamlet	rdwich	dry.	(e Sour)	Rad gands	tfe Sour/Ms hone	rdden/Tersple Ewell	te 2cu/A	Any Any dde Dedi	North Deal	St Margaret's Castle
H	Buildhon Ri	1650'EW			14398 W	152728 M	141400 Ca 141000 To	145548 (y		157635 Ut			144438 51	Ŋ	141309 AV	- 3	15626 Sa			157600 Ut		1420S To	3 3	1549D Ea	10000	14202254			150742 Ut	151668 Ea 152325 WI	152528 WC	144877 St
H	Bugues gr	2,000			650344	63.206		0.0000		63.892			_	90000	681177	624810	635080 633087	62,618		630763		631724		630003	03400	625873			62.035	635278		
H	(bbjicasjou suas (µs)	gra gra	9100	0.65	1.4		0000	1.74	000	000	1517	010	000	0.18	900	800	011	900	0.1	0.00	0.18	000	57.5	000	000	262	600	9900	000	000	0000	003 63200
H	(14 'MM' 10 or) addu uddy	1 2							2	28			fi.	70	-	-	7.7	a	3	22	2	2 2	2 :		2	d :		ŏ			,	086
	agep Austro	2,03,/2017	ANAZOTI ANAZOTI	O7/OS/2017	13/05/2017	yoyzon	G/06/2014 03/06/2017 FL 04/06/2014 04/06/2017 FL	1,06,2017	,06/2017	406/2017 404/2017	NO7/2017	AV7/2017	,07/2017	28/07/2017	11,006,2017	,V6/2017	27,08/2017 10,09/2017	11/09/2017	7,09,2017	AVANZOT	07/10/2017	07/11/2017	13/11/2017	25/11/2017	N12/2017	12/12/2017	712/2017	06/01/2018	7,01,72018	19/02/2018	7,02/2018	2,03,2028 2,03,2028
H	edab moleton	72014	7010		18,05,2014	72014 2	/2014 O	72014	72014	72014	72014	0 2010/	72014 2	910	3	3	72014 2	1,09/2014	72014	7014 2	/2014 0		72014	2/11/2014 2	73014	1 0/13/2014 1	-	- 01	72015 07	EAVO/2015 11	72015 2	72015 07
	verubosu	10/21	2002				20,00	10,06,201	02/90/11	2002	0,00	000	28,00	26/07/2	01,090,200	90,00	27,00	90/11	20/0	20,05	07/10/2014	0/11	10/11/2014	201	TANK T	-		00/01/201	0,00	ZATO	27,007,12	10/01
		ved matters application for 31 dead lings (Bindispale), access, scale), layout and inner de details pursuant to outline permis sion (DOV) (IQVD) I phase 1A Binnerobed by the control of t	e de la companya de la construcción de la construcc	to be derrolished)	hange of use of dwellings to form a 12 bed boarding licelity and house permit commodel on, together with the erect on of two, two-storey side extensions (a lating anges to be derived hint).	conversion of two bases in quinto dre angle reacertais owes in qualified building in corporating four flats. Action a spid authorifor the evention of a detection building incorporating four flats.	na rescrictio	fred on of two obstached dwallings and creation of vehiclate access fred on of two obsellings, garaging fix this as and as soot accel works (rein the glouds), acked and then are all and the second the glouds of the glouds).	ng to be demai shed). rto three separate red derial (CI) units, rear a tersion and	remail alterations Zalos, 2014 Author application for the erection of a detached dealing and meation of parting Zalos, 2014 Zalos, 2014	No envenir attrictique des no relevant development of 200 desile projekte. Re envenir attrictique des no restend development of 200 desile projekte popular godes in projekte projekte projekte popular projekte	ce behind the dging lexisting	and associated car	Childhen application for the erection of a detached dwelling, genega and creation of retried in receipts detection to the creation of a detached by the control of the con		to disk alon of set sizing cheefing to form two separate dwellings and elevational resident (innervation) and control of the set set of the second to the set on an entitle to the second to the secon	of-cetainediles	ri or approval for the drange of use from an agrioukural building to a residential he ding. he or or of a obtained obset ing (seating buildings to be obsert bland) (an emblid plans	Areach and part guides and bare to more of explane to account read traces and broad early on the party of Breath on of 4 not cheep this on 2 for of former party on, and response description of and operation	derrolehed.	fred for a basic so been well constitution of a very basic scenario basic about of parties. (9) fred for of a basic and obsetive and there buy agricultural building with off or over to	to be removed)	A Woodnesborough ding garage and		If the and is soot ated on pushing in the analysis of the control of the analysis of the control of the analysis of the control of the analysis of the analysi	i vito two residential	a residential dwel fry	uthre application for the erection of a detached dealing and corn traction of a Phole or access	replacement, dwelling (existing dwelling to be demokraed). dwelling and contrust on of a white uler access.	red) on or a solitative develope in gents constitution or a view cuit in constitution or or a submittee constitution or or a submittee constitution of a solitative developed in early constitution of views of an attached developed in early or constitution of views of an attached developed in early or and or an attached developed in early or attached develop	Tax and associated	ats incorporating 3 to be demolshed
		ping, aco 24/10/201	oterace	and parag	incitity and to storey s	See in corp	contained flat and on	aced work	0 units, re	True and o	ent of 20 Walk, and ating lands	Hickorac With an dif Sing and he	der access	The Bra	5	dedings	stothree	albulding e deredal	and provis	Section	uratbuda.	racess racess	deith Ros	pattur	1099 for 1099 for	ra budding	buldingto	ling and o	dading to	der access	contained	iling igs and 4 f extension
		gs (brodsom mis sion DC	an of a vet	putprigue	d boarding n of two, tw	ached but	rs to a self contained	ation of we reclaimed,	derail (C)	ached dec	developm d, Hunters s incorpor lands apin	ed garage gates fen	on of vehic	nt or the enaction of a detached dwidling, garage an	ention of set the build ne into 4 self-contained fits	o separate	acondition	n agricultus il dingstot	rbubbers	etholding.	ay agricult	of which endertial	worls, Sar on of a dat	Notes to	ted arr par (DOV) OF/X d ated worl	n agricultu	grio.bural	ached dec	greestre greestre	ated parks	ea to a self	udine application for the eraction of a detached dead ing. Varinge of use and conversion from offices to 2 deedings and 4 flass. Is onless to rear elevation (existing singles torev rear extension to be
		At duridite outline per	constructs	(o)zive	re a 12 ber	on of a del ad	upper floc	ng facilitie ay to be de	not shedt parate res	on of a det	residenta recedas Fie illary work ts of way (ind detach ind detach well dive.	controct	on of a der	40 6 50 6.0	to form two	finkands	use from a	e of forme	/IMeado	indtheet	dorestor dorestor	the erect	Challe San	permis son s and a so	ne from a	ne of an a	on of a det	erit dwa ir	ind control with associ	жогар ж	on of a del on offices ing singles
		deaton for unsuant to	d dwelling.	andpreg	Breg to for ther with t hat	the eracts	weeken of	res prog d2hspe B	g to be de to three se	r the erect	fication for as from Ha apaths, an public righ	doveling doveling retrospect	dowelling.	r the erect	building	g dwelling	wendon of	durge of doveting	ingsonst par rouse	Joneting	Danca rg.	Sueting and Acation for	Oté O. a. Ha dication for	Sucting.	Schweling: Palerning: Picke zones	charge of	charge of	r the erect	dreplacent driveding	1 Owelling	wersonof	wenion for ation (elist
		d details p	a dande	a dwd frg	ate of dwel	dication for aldingto be	se and cor	be odesid send ten	a izing bulldin n of property in	trations distation for	atters app , with acce paths, foc	a detacher a detacher an access (a detached	a cabon for coss 9 deelings	of estating	of existing (amended)	ne and cor	valfor the a deadhee	4 no. dwell drugs and	a desirance	a desarre	dandred dandred daterrapp	OSV/15/O	dadede	red on d'a déadhed dueil ing and qu'ac e estant oul ine planning perm nduding proposed with its access an	ft, in order nat for the	ad for the	dication for cons	a designed Marrip a ristadore	a detached an ettached	se and cor erations	al cation for use and cor o rear elevi
		teravedn spearance setals)	rediono	redion of	Dange of Iccommod paragesto	Outline app col strig by	Dange of	region of region of subsiding	pacetoria	offernal alto	i a evedn spen space oads, syd- iterations	redion of redion of redion of	redionof	Suthne app rehiou'sr a	Conversion	lub da sion sherations	Serrols hee Turnge of	Morappro Swdfrg tredtonof	ind details red on of salarig but	redionof	arting arting	redion of redion of	Tanvedn	redionof	redion of spraces reducing pe	hior Appro	Y or Appro	Outine app	amended a	redion of redion of	Pange of a	Outro app Dange of a salconies to
	\$100 CARLON (\$200 CARUO (\$200 CARLON (\$200 CARLON (\$200 CARLON (\$200 CARLON (\$200 CARUO (\$200 CARLON (\$200 CARLON (\$200 CARLON (\$200 CARLON (\$200 CARUO (\$200 CARLON (\$200 CARLON (\$200 CARUO (\$200 CARLON (\$200 CARLON (\$200 CARUO (\$200 CARUO (\$200 CARUO (\$200 CARUO (\$200 CARUO (\$	Josephan	Joer	Mrghan	Joer	Deal .	Down	uppen	Josef	Mrefrans Cast Studdel	Ded.	Gregotown	sarets	Shephards well	JONEY	Mrighton	Josev Sandaldh	66		Mrgters	Grapdown	Court	espouc	Tathy	reston	Jose	- 61	-ydden	A M	t margarets Jed	Jed	2 Margaret's Joser
I	ssuppe jetro,	1	$\prod_{i=1}^{n}$		ΙŢ			ΙŢ		П						$ \ $				II		IJſ		Il		1						
		8			Artherd															Ш		Ш										
		beyttere	awa		on Boad, V						ortey Place			500						Ш		Ш						L				15609
		L Down (At	ws Mon.		e Wingd			une	Daw		Deal(Tive		Offe	b wel CT15								4				1	lane, Ad	enCTS &	A GIA	CLIEN		et's Bay, C
		white and	o I Math	ueo .	b, Port Zon			MA NYESS	lais Pood.	Studdel, CTE SEY	, Boden,	s	rgant's at	Shepher				5		hara		og (aruan	dans.		s	100	dage, tre	Road, Lyride	o Maran	o warding		2 Marga
		n Btersion	Jacksonk	ry Most, Ly	иснвол		r, Dover	den dos,The L	M pur pro	誓	Jachlan) Sve dou	load, St M	horne Roan		ukhu	7.	Serlend /	Sandwich	treet Wrg	down	ting Park A	Vodratio	Wahrer	reet, Prest	701)	di Fare Co	artectury	Ding our	Float, Der	et, Deal	sbuyfload reet, Dove
		effeld Urba	or food and	Hgh Street	ins & Land	MCTASE.	huch Stree	y Road, Ly or Bay Buc	corefletdi	Wrightra owns Close	Sholden, Cl	recraftos.	on, Reach F	us q 44 Eyo	Down	Sreet, Wi	ferride Eur	and Farm, L	lew Street,	reman, tax	Soud Nage	oud & fron	Havnik, M	try total Board	age, The 3	Dover L.	o Greation	tope Inn. C	w lightho	Mongehan Sad Merus	7 High Swe.	1 Passel 9.
		e IA - Whi	41710000	to Deliveren Jee & Jo Lancenbury Nobel, Lybber The Old Fairground, High Street, Wingham	\$ 10 Nava bon gardens & Land at CHB CLA, Port Zone, Willingson Road, WH field	& Abert Road, Deal CT14 918	Spar foot, 18, 2 Out h Steet, D. 34135 Snarpte Street, Dover	t Léé Cartarbury Road, Lydden Hope Bay, & Hope Bay Budos, The Lees, Xingodoen	Let correct of Descorafield Road and Miles Road, Dove	97.8.97AHigh Street, Wrighter Land adjacent to 17 Downs Oos q. E.	en Deal &	adjoining 40 Edimonal Ro	of Rive Batton, Resol - Boad, St. Marganet's at Ciffe	r of The Coach Hous q 44 Eythorne Road, Shephards well CTLS 6PG	tone Road Dose	age, 14 High Street, Winghan	ahem Meadow, Terrgle Ewell dar Breet, Sardel dh	Black Birm, Overland Firm, Overland, Adv	r of and 50 New Street, Sandwich	ngory stand, near of 67 high Street, Wingham direar of 16 Gore Terraos, Eastry	easts, Victoria Road, Kingsdown	Not les, Downs Posts, East, Muddel of 44 Sals buryfoold & Fronting Park Awmon, Do	relibridwork, Harrrift, Woodns borough	wayne Way Eastly More TiControles Board Wahner	veston Gar	Re X, Barwick Road, Dover CTJ 077	Sable Block, adito Great Voil Farri Cottage, Voil Lane, Adv	adjacent to the Hope Inn, Canterbury Road, Lydden CTE, 207	and 46 h	Land rear of Parmerston, Lighthoose Moud, at Land adjacent to 162 Mongeham Road, Deal She adjacent to 9 Orchard Mense. Deal	oclasork Pharmacy, 7 High Street, Deal	and rear of Who ohites, 46 Salaburyfload, 486 Caabe Street & I. Pussel Street, Down
		Steat Phas	andrear	The Old F	9 & 10 Mar	34/56 Abor	Upper floo	Ste # 164 1&2Hope	undat cor	urdidio.	andbetwe	undados	undrearo	Rear of The	137 folianza	Foly Cottag	Maken 1	The Black &	andrean	Gregory's's Andrearo	Correson	The Politics Thear of 44.	Burnille	d3 Surayne	greekt	Silve II, ben	The Sabbe L	undadaa	Ada, Over	undadas.	Cochaoch	Jandrears 34-36 Cash
	egocrated Site Policy No	11.0	П	Ĩ			Ť			I	M3 M		Ц				I			(V33		I	ľ	ľ		8	Ľ	П		П		П
þ	rppn scatus (Not Starbed, UC, CP) st this a "windfall" application (Yor M) st this sanden lawk ules	2 2	2 3		2 2		2 2 2 3	2 2	> 0	2 > > >	2	2 s		22	>	2	UC Y Y 76 Y 70	>	> 0	2 ×	× ×	e > 8 >		. A A		2	2 2	× ×		- 2 -		TAXOONO NG Y Y
t	TO THE PARTICIATION CONTRACT	13,00007			14,0057 M	13,01011 N	14/00207 UC	20 M	100	94 SWOO'S	2 9	9 8	72	24/00005 NG	2	3	72 0		98	14/00/20 14/00/20 14/00/20 14/00/20	40087 uc		40062 00	14/00/20	8	12/00111 No		A/00@4 NS	D \$1000/1	14/00277 14/01267 15/0167 15/016	14,00087 N6	0 8
		000		100	4,00	3000	4,000	V 400	1400001	100	300	400363	4,0084	900	400	4,000	4,00	9,00	3/01064	38	8	Š	9 1		N N	의 현	1 8	0,0	400	\$ \$ \$ \$	4,000	ğ 8

The content of the	Convenient				t gán 0 - no arrendment to ske as site complide	This is the renaints of hase I (outsing the SO unit) in ORM supplication has been submitted but as the develor is stall or on it been to every notical on that the development construe with the build.			e phosing is reflecting the ypictions on site and there is very vid call on that the very vid call on that the widger will be leen to y piece the development, within 5 yr period.							sendment to make site riplete				owners of Discoury Park. The been consulted and the salege has been agreed with	Wet gain of 1 feerefore 1 deducted from letal phasing figure (in \$114.5)		Net gan of 2 ferrefore datact 1 from total phasing figure (in SYM.9)		widoper (Wimpey Hornas) and a landowner were unable to adhagnerners, on the puchase			The phasing of this site is in accordance with the rate of delivery on site	from the total phasing figure (in SMLS)	
Column C	besudg ton stim to of		ш	t	ěŧ	FH # # 5 5 6 6			£38835	Ш	t					5 4 5	Ħ		Ħ	£ 2 % 6	223		225		868	Ħ		£ 2 8	2.5	_
Section 1	8ECE browd beards zim to oif		H	+	+		H			$^{+}$	۰			Н			Ħ		H				\vdash	Н		H				+
	TE\/SECE grinners		Н	+	+		Н			$^{+}$	+			Н			₩		₩				-	Н		Н				4
	ac\zcoc grissoft																ш													_
	AE\AEGE grinneli		Н	+	+	2	Н			$^{+}$	+			Н		-	++	-	Н				-	\vdash	_	Н	_		-	4
	EX/CECC Busines		Ħ	+		6	H			- 1 1				H			Ħ		П				1	H		Ħ				7
	SE\SECS grinnel9		П			έ.				П							П		П											Ι.
	DE/SEDE BUINNIA		Н	+	+			_		+	+					\rightarrow	++		Н				1			Н			-H	4
	62/8000 Business		Ħ	+		4	H			Ħ	t			H			Ħ		Ħ				1	H		Ħ				7
	BS/SSOS grinnels		П	_		10				- 1 1							П		П							П				_
	22/S202 Busineld		Н	+	+	- 2	Н			$^{+}$	۰			Н			++		Н	8			+	H		Н				-
	25/ACCC grinnel9		ш			É				1							ш		Ħ	£					33	Ш				_
	vz/ezoz Busniqu		Ш	-		2				Ш	L						П		Ш	£					8 35	П				_
	zz/zzoz Wasseld		H			*				H	۰						н		H						8	Н				
	12/0505 gnisset?		I			£.					t						ш		I	£					30	Ħ				
Column C	02/8105 gninst9		П	1	,	2	6		31	1 1	L,			7 7		7				8				1	90	П	1	23	-	-
	81/CECK grinsd9		-	Ŧ	F			-	3		H				-		H		H		- 14				-	H		2	- H	
	construction (Column 5 plus Column T))		Ħ	0	0	51	~	0 "	\$	-	1		٥	1.6	-	0 4	- 0	- ه	Ħ	8	~	-		-	223	-	-	Ę	~ -	7
	no gniniemen stinu to oli el) stinu tastas ledo?		Ш				Ш			Щ	L			Ц			Ш	Ш	Ш			Ш	╙	Ц		Ш			لليــــ	╝
	No of units lost during the survey (Le. units demokrable or change of use underway)		ĽΙ	_	ľ		L°	1 1	l °		ľ	L	L	Ľ	٥	000		Í .	Ľľ	1		L°	l °	L°	_	ľ	_ °			ŭ
	Delts completed during the survey year	0	0	1 1	1		0	1 2	, z	00	ļ			0	-	10		- 0	0 0		- 0	0	0	0	0		0	17	00	0
	bahets for is fun to ow method to the standard of the standar	-	₩		10	5	-		2		Ļ			- 22	8	0 4		.	H			H	1	H	- 2	1	-	9	- 4	_
	(D umulo)	•	H	-	y 0	9	~		P		+-	-	-	91	-	0 2		-	H	8	-	-	-	H	22	+	-	8	-4	4
	Net number of units on application (le Column P minus		H	0		1			ļ .		١.		١.	L	۰	# 0			Ц.				ــ	L		Ш		-	- 0	
	No of units lost on application through demolition or change of use leross)		Ш		L				ـَـــــا	Ш	L			Ц			Ш	1	Ц			Ш	L	Ц		Ш			إإ	
	No of units sermitted on solication (moss)	_	1	1		87			F	Ш	L			1			Н		Н	9					22	Н	_	8.		4
The control of the	aureu / apoo p.m.M.	ğ	8	0	8 8		N.	8 0	_ E	90	8 8		9	Ŋ	Ŋ	20			P	9	ğ	20	1 8	9		2 02	9		8 0	.0
The control of the			Ш	1			Ш	iden	1	davel	J.				all a	9	life	dovet	Apriory				80Yon	urre		9				
The control of the			Ш					4 & Shc		hipher 8.5hc	200				r) at 0	Mittee	th at C	hiphic	# 25 Sho				85 V de	r) at 0		Withou			As her	ē
The control of the		5	theid	Cwould	11	3	th Deal	the Dec	§.	de Dez	TI CREE	1	6	fi Deal	Pripared	e gour	Wrgaret 1 Court	some/2	ton fib	6	þ.	au.	ton 69	brgant	010	e Sour	92	peg	ad gare	d le Fe
Part	3gmm ve			D) No.	M C			2 5	- A	8 Mis	2	- 5	. 3		35	S Little	ORSEN	II Ave		a San	8 88	way or	1		48 Web	200	20 Web	24%		900
Column C						1450		1521							1456.	1535	1663	1885	1522	15964	1516				1499	1579	1510	1452		
Column C	Sugare and	33058	state	53.541	30035	9009	33300	300	75037	52825	100.00	30570	demin	37572	36892	SHE	536636 536636	2,923	31118	9000	3700	G TOO	31500	35718	0830	60,525	137820	31123	33000	20054
1 1 1 1 1 1 1 1 1 1	(eq) ware upgeneddy							9 5	8	28			8			15 6	000	3 89	11 10	9 51	8		9 51		9	90	80	8		
The control of the		ő	П	000	0	9	0	017		310	1 00			٥	-	2000	100	90	ľľ	ns.	ő	8	1 8	٥	=	ľ	۰	~	200	9
	Appn type (te CL, RM, FL)	5	L	,					. 2			. 2			ے				H		_			14				2		1
The control of the	agap Andra	2028	V2018	V2018 F	TOR	805	720.86	2018			1010	300	300	/2018 F	72038 F	2018			72018	70.80	2038	/2018 6	70.00	/2018 Pa			/2018 F.	72018 Pa	72018	VZOIR
The control of the		27,039.	07/04	CE,OA,	17,04/1	2002	COLUGA	12,005,	290042	00000	10,000	25,000	20000	13/07/	15,07/	17/07/	11,006,	17,087	25,000,	760/10	760/20	76001	01/10	01/10	00/100	00/10	06/10/	12/10/	10/10/	20/10
	efeb notabed	2015	72015	V2015	2015	2018	/2015	2015				300	9016	/2015	72015	72015	72015	7015		2015	2015	2012	2015	/2015	/2015	72015	/2015	72015	72015	V2015
Column C		27/03/	O'O	08,04	D'ON,	74008	-	2012	z kov	00/00	Trick	3600	00,000	10,07,	15,07,	10,07,	11/06	M,006 17/106/	ZAVE	/60/10	0,00	1000	01/10	01/10	01/10	00/10	01/10	2710	M/10,	20/10
1 1 1 1 1 1 1 1 1 1	noitqismd	dre	cand			nary mary up to th, car as soft		zde	p k d d	П	roof		104		, y		Ш	2	П		down	aso				П	. oo	ting to and		è
1 1 1 1 1 1 1 1 1 1		Removal of Naming Pennad on DOV/IQOACI for the erection of a detached by Incorporating (is fits together with the erection of a car port with terrace above feet given bush rigio be derived host).	Conversion of barrykovage building into two real dential dwellings fred on of a disturbed dwelling and areas. Oreston of vehicular access cand asse	saching Berrander exist to windows and reak at location of gazage). Outline 4ppl sation for the exection of two dwelling (asking dwelling to be	personnecop freds on of a databad dwelling (a lating dwelling to be denotabed)	Cube priving gold catoolic the communition of up to [ADC and Lorrechfold Cube Cube Cube Cube Cube Cube Cube Cube	fred on of two three stony dwelving and construction of whicker access and associated or partiregizat demokton of eaking barry. red on of a designed right breakless boundary treatment and eaker contain	derection of existing their ling. It award natural spake alon for approval of the access, appearance, layout and ideals pure such to out in permission DOV/12/Ref) for the election of three of the divige.	is an extend ration species for the central of the	(ned) on of a data dred dwelling treds on of a dwalling	Change of use and conversion to a rag encountrial ower rag. Change of use and conversion of grade to deeler ng incorporating a front don't en	The arved mattern spoke above the reved on of a care home (use class CD) and creation of a cone lies string building to be derived indeed is pursuant to the unit strings.)	Ourge of use and convenion of this and second thou to four flub, confinad us part ground thou for commend it off to (Use Class A.); and ass critical internal phresions.	bredion of 34 dealings, eatheroach, gerages, associated parking and lands capit seatsing buildingto be denoisited)	Fred on of the obleadhed dwellings, as sooked parting and landscaping to ind us or counting and landscaped terms es to part below ground dwelling (sel sting dwell south and west wings to be deen oblined).	fired on of replacement dwelling last strig dwelling to be denote had. Fred on of a pair of sons dotal had dwelling	Conversion of turn to readerful the line. Tred to ref a datached death by and oredized to of a white dar access a transfer on to existing a tables and burn to the lates or excisor to sinite deep re-	redionof as Suthe applic	fred on of a detached dwelling. fred on of a detached dwelling and great on of pathing	when the plant of the three depends of the in this few than every background greet every background and personal properties a dependent and the plant of the angle of of the angl	Change of use and conversion of basement flut into 2 beda b, creation of a front downer roof extension, red at ement of each fing rain downer and roplat ement was and doors with upin.	Fredi on of a roof estans fon and eleuational absents are to facilities the third durings of and convention of an eability tock to a sid contained fluit, and replacement bay ai indow to froce eleuation (amended description).	Untilgo or use and conversion for the box set conservoirs. Change of use and conversion trio three self-conserved has (mysky property at property).	t as aved matters application for approval of appearance and landscaping (detail ours want to outsi ne parmitis fon 0.0V/13/00208) for a detaidned dwelling.	Greds on of 22 dwellings (including 66 affordate units) together with associated vehicle a access, car publish, landscaping and opens pacificmented plans).	credion of a database dwelling and as sociated with class access.	intervante a população de en geno de activa en acida a população de estable d	Reseved ratters spektikon puraute to odi tre permission DOV/HAVDII (ret the spewarzen, lupot and ratio; air of feno, dwellings teget for with panage parting erd oding all hymary ratiod details, adoptuse IA, Pruse II, Egit HII). Writt aid 900	Change of use and convenion to two self contained files. Price agrowal for the convenion of an agricultural building to a dwelf np.	Credit of the district and conserving and conserving and conserved and conserved plants)
The control of the co	\$10KTH61592		Ш								,				ş		52	pa	Ш					161		E				ē
The control of the co		646	390	ngdow	P.	3	,	7 9	Sec.	thome	- Carrier	3	di di	١,	Margan	Henden	Margan	eyara	Ļļ	6	,		3	Margan	,		-	ě	100	pelleR
The second secon	szenbba latrod	ž	lê .	10	90	Š	90	90	1 - 2	S o	5 5	1 6	Š	Dec	ä	700	100	A AV	9 6	- 3	ě	190	i å	135	90	12	»e	ě je	o a	š
September 1	ong Angus eng prosence	See at Pilov (see What Stand Street, Sordwich	Onipp Cottage, Old Furk HI, Dover, CTL6 2011	Size at Gardan House, Magodown Hill, Ningodown, CT14 &A	Sentro, y account reads, integrooms, t. Lie duri April Cottago, El eris Road, Deel (CTL4 90)	n Barrel ex, Uned south east of Archen Court	Size at, 100 coof fload, cheal, CT34 00,0	Proggest exp. Lones MH Law, Deal, CTM, 966 Januari (N. M 16 Sente Unit and, What Peel	And at Sakasi, Neth and Social of Grow Rock, Textor (T3.12 Presentings)	Size adjoining 3 Valley Wess, Wignore Lans, Cythorne, CT15 MU Land Reser of the 7, Charich Lans, Deal, CT14 SQD	AT WESTER FOOD, USER, LILE AND	Copper of the cof Powell Price. St Tocorde V also Resent Care Novel	2) Marker Greek Samble th CT18 60M	Sund Off, Ark Suny, Deal, CT ta (PX	Upper Preedown, Ung dawn Road, St Mergunt's at Ciffe	The Ani, Short Street, Chillender, CT3 199 VO Lendon Road, CT17 (99	Acrepinde Blann, Longinde Robal, Weston, LTS. BY Star NO The Bruckley, St. Margarets (Boat, CTLS 600) Blann and Rubber & American House, Survices Law, CTL 200	and (N E futtorice fload and fronting The Glas, Single robard, CTD TNS 31 Domain Avenue Roth, A Wei har CT3 389	Land to rear of White Lodge, Lower Mill Lane, Deal CTLA 9MG Ster /N SD-RL Releasons Read, Down, CTLP 550	Stoovey fint, lavingate Steel, Soroketh, CT13 990	42 The Strand, Walner, CT14 700	Road V	Annew Tribres, Under, L. D. Jan. View Roos, 9-High Street, Down, CT16-109	She at Lindey, Station Road, St. Margaret's at-Caffe, Doser, CTS5 GTR	4 January Station Road, Walner, CT14 BH	Let new Loyal hout, Lipsi 10 family, L.118 A.1. Sand between LE & The Vinency, Rew Breet, Ant, CT3.19W	Ske asj acert to 3 Herschell Boad East, Wifner, CTL 6 750	Phase 1.8 Sub Phase 1.A, W.U. (bind south east of Arches Court Road, WH Field (FM lip zeans.). Richmod Park).	215 London Road, Dover, CTLT 0TD 2017 readon Shad, Lungdon Averses, Adv. CT3.259*	9 Clareroe Road, Capel le Ferne
	Sn'y brail rebrag sirth at	z	H	>		5	2	2 >	· k	> >		901	2	z	2	2 2	2 > 2	· ·	١,	z	z	2		-	3	N IV	>	5 z	2 2	2
### NOUTHER CHAPTER 1 1 1 1 1 1 1 1 1	Appn status (Not Started, UC, CP)	-	N N	> .		2	>	2 2		2 2		2	-	N	>	2 2	× × ×	2 2 5 2	2 2	-	-	> 3	2 >	, ,	N S	N A	>	2		>
	THE REMITTED APPLICATION number			4						, ,				ľ	2	2 6			Ш					ľ				2	213	1
		Stoons	10,010	14,0100	SYDOR	ANIOR	15,000	S,tozz	Sytooge	15,002	CANON.	AVONA	Sme	4,0125	2,008	Store	SOON I	SYOR	STIGA	4,000	2,008	1800/1	NO STORY	200%	4008	NOON!	15,000	3,000	2006	15,00H

nt Planning Applications

	ESSC bronged based given bo old			Н	Net gan of Litherefore debut 2 from total phasing figure (in SYR.5)				Net gin 1 ferefore ded.ct 1 from stal phasing figure (in 57H. 9		Net figure Diberefore debut 1 from btal phasing figure (in	ž viice							Net gán 1 ferefore deduct 1 from tela phasing figure (n coa e	Phusing assumptions reflect current bald out rates which the development on about on saferation. There are no infrast buck ture.	Phasing assure pations or their current build door rates which the devel oper as almost or rateful. There are no Pirat bucker.					Wet gain O Peredore deduct 1 front cotal phasing figure (n SNMS)		Net gán O Perefore daduct 1	TOTAL COLLEGE STREET, THE LEVEL IN STREET, STR	Net gin O furefore didax t 1 from total design flavor (n CME)		
	GE/SECZ Burnig BE/CECZ Burnig CE/SECZ BURNIG											F	H											ŧ	F							=
	SE/SEDS galanting	H		Ħ		Ħ			H			F		Ħ	1			ŀ				H	Ħ	Ŧ	F			H	H	F	H	=
	EE/EEDE Buinering	Ħ				Ħ			H			F	F	Ħ	1		Ħ	ŧ				H	Ħ	ŧ	F			Ħ	H	F		
	TE/DEDZ Buyenya	Ħ		I		Ħ			H			F	F	Ħ	1	H	Ħ	ŧ				H	Ħ	ŧ	F			Ħ	H	F		
	os/szoz Puneud es/szoz Puneud													Ħ				ļ						ļ	L							
	BE/CZOZ Bunnyd	Ш		11										t	1																	
	at/stat Punnya													Ш																		
												H		H	ł									t	L							╛
	EZ/EZOZ Bujonya			H										Н	ł			ł														
	DZ/SZDZ Buyungi OZ/SZDZ Buyungi	H												H	1			H						H	F				Н			
	61/8102 Punneyd ⁵⁰		^	Ħ			-	* *	-			t.	1	#	~			1				1	7	1	-	-		-	-	!		-
F.	application which are either not started or under construction (Column 5 plus Column T))	0		-		7	-		- 40			-	+	T	n 0	~ -	0	+				1	-	1	-		e .	-	11	-	۰	1
-	(yewnobnu seu lo agnedo so badelomab. (yewnobnu seu lo agnedo so badelomab.	0	0			0	0				-		0	H	00	00				0			۰	0 0		- 00	-	-	- 0			0
	Units completed during the survey year	Ī	0	00	0	0	٥	00	0 0-			0	0 0	۰	0 =	0 0		0	- 0	0		0	٥	0 0	۰	00	0	0	0		1	۰
	betwate not rather to off an more relative to off an more relative to our annual section and an annual section	0	-	000			-		- 00		-			H	20	0.0		+	8 0	-		1	-	+	-		-	+	-		0	-
snuji	Net number of units on application (in Column P m Column C)	-		-	1 -	*	-				<u>'</u>	-			3	2 0 2			-			1	1	1	-	0	-	1	-	- 0	4	1
30	No of units permitted on aptication (gross) No of units lost on application through demolition change of use (gross)	-	-			4	-				L.	Ľ		Ĭ	2 4		Ш	_	-	-		1	-		_		-				4	-
E	bleffeest) - 5 to brail begolved visuolvert - 324 A	0	é	Ø.			,	20	o g g		, 1		D)		00	2 2		Ø I	g s	Ď.		, o	٠	. 8	į g	g o	ğ	d d	d d	d 8	ğ	ğ
	мини / вроз ракуу		ě									g.			Jones		qeu		é							9		Philory				
		arkes	0.00	Itte Boor/Mahtene	ur/Ashton			shorough	Di Di			mer's at G	١,	9	NShaphen ar/Mshape	tfe Bour/M None	Widdle Deuf & Shidden		ands		. ,		_		ur/Watter	toodnesborough observiterable beel		Station, Elvis ValeBirtion	Sarbeith	Margarett at Care	Pier	tte Sour/Ashton
	- Control	Tower			nte %	aphas	Castry	Woodw	on and	Died.		St.Mrg.		pyronibus	Cyhoms utte Sc			14100	3 3	9660		Wrethern	Whatleb	Whather	Utfe 2c	5.5			Sardel	C IPC	F	
	anifton 55 ft	14206		101101			15519	155838	14872			14603	_	957891	15755	160620		150186		16181		157522	16480	30991	16038	156200		11	1588	14676		161322
	3 W Spitters 853	631738	00949	09050	62.20	110929	930710	63962	03.000	nacy		633874	90259	812559	12,800	28/9/29	20000	93569	9009	9220	2011	62400	51000	9300	625023	628659	180069	01/110	630611	COMES		627610
	Application area (ha)	5000	810	000	610	037	000	900	100	200		0 18	600	900	000	950	9000	100	5100	1000		0.28	910	200	000	250		900	000	0.00	900	007
	Appn type (ie OL, RM, FL)	148	-	2.0	1	7/8	VAIS	7.1	2 20	3		4	146	1	746	756	J. G	961	4 9	i i		961	'V o	1 1	1 1	100	1	12	1 8	1 0	71	N 6
	100 A	SQUOYZO	107/11/20	13/11/201	102/11/01	102/11/201	102/11/20	M/12/201	20/12/20	10000		102/10/50	107/10/11	doz/toor	102/10/23	10,02/2019	12,02/201	16,02/201	17/00/200	102/20/51		24,02/201	102/10/10	102/03/20	17/03/201	17/03/201	107/100/10	01/04/2029	13,05,2020	WWW.	16/05/2020	18,05,701
	Section date	0,2015	1/2015	10/11/2015	20/11/2015	1/2015	1/2015	04/12/2015	EV12/2015 EV12/2015	373016		9102/1	9102/1		2/01/2016	1002/2016		3/2016	D/00/2016	2/2016		2/2016	3/2016	0,00,70016	3/2016	2,03,2016		2016	2016		3016	5/2016
F	Searchtion Searchtion	SV.		D/G	1 1 1 1 1 1 1 1 1 1 1 1 1 1 1 1 1 1 1	i/or	27/2		(A)	i i	1	700	VII	W P	200	N/G	χα	2/03/g	_		()	36,0073	0,003/2		N/A	N/II N/II	- 8	++-				×
	THE PERSON AND ADDRESS OF THE PERSON ADDRESS OF THE PERSON AND ADDRESS OF THE PERSON ADDRESS OF THE PERSON AND ADDRESS OF THE PERSON AND ADDRESS OF THE PERSON ADDRESS	Conversion of ground and lower ground floor to ma somete. Conner of the and renovation of an observable of the teachest has been expended as	doment to rear stability, erection of one detached dwelling, torrace of three dwellings and creation of such the leadable entered on and sufferd diseases the production and sufferd diseases the production of the sufference of th	Convertion of the signal of control of the signal of the s	in tout in a value of the control of	freed on of four detached based was creation of anew access and alterations to exhall regulations and an outsided works.	construction of a vehicle access (betals pursuant to Outline Remission DOV/13/ODD/(generated details)	Dange do us, convert on pretail dereal born et enemon de gegetatura bading to provide brid de bles, erection of a telestred and a part of sont detarbed obselves, conner for de bello gange and as solated parking enclareds aping jin skipty sheds & talken to be dereal bello gange and as solated parking enclareds aping jin skipty sheds & badings at our from guest from to three suit contained this.	Soldine application for the en- fred on of the oblighted dus-		fred on of a burgabas and associated parking (easting burgabas and associated	occools are good to be the control of the control o	Change of use and conversion to a single residential dwelling.	breats on or a detached dwelling and great on of white dat access Freat on of free detached dwellings, paramos and creation of vehicular access less than	outbuil dregs to be dernel inhed). Erreds on of a datached dwelding, garage and construct on of whicular access	burking and the odebacked due dilings and gangles, oreal on of whicher due access, car genting and as conducted introducing any (central by building in the dark of the conses, car profit out of an attached female are and formation of our website in a cons	freed on of a databaid dwelling (a laking garage to be demot blind.) Change of use to a maind use as a residential dwelling and two office units (builder's	w od stropo to remain as ea izitig). Change of use and conversion of two stops into a single naisbortal dwelling with singl	stony extension to rare. Treat on of two obstached due dings, creat on of whicular access and patching (east ting intended locus in the obstached locus).	Durge of us to a right as blond a beeting.	egypotra o'n comenge. Ben wed mateon spekelal on for access, layout, scale apparence and brotic sale; for	on one or one and convenion of enkaker garage to a residential dwelling together wit a single storey side and front extension.	fred in of a disadred dwel by and jarage and replacenters garage for 20 Archers Court Road Tred to not disblacked dwel fress with sarases, creation vehiclass access and associated	ands caping. Exect on of a delactived dwellings together with oreation of whit clair access, painting and	and subject of a replaced to the subject of the sub	in the derivative of the control of	του ενές contained the time contained as access and lower for the process and lower for the process of the pro	corrections). Charge of use and convention of that floor to form one self contained flat.	Erreti on et a aktorio develang (deserve develang bevelang bo demetario). Outline application for the enection of a detachad develang and new vehicular access	Crange of the and conversion of the space is a single over reflective.	Change of use and conversion from other groups to office on the ground hoor and four apartments on the first and second floor selfs as octated abstrations.	Prior approval for the drange of use of an agricultural buildingto aresidental dwelling and assiculated operational development.
	insersalitied.		. anne	Predicts	estone			nesborough	regoven			aptiereme		Proposed	Dephads will Mrgtare	Preston			1	toer		Mrgham		ner		neborough		Code	Moodresborough	Direct S		
	zzerbbe letrof	Dose	94.5	Pres.	0000	Staple	Castn	Wood	× × ×	- 6		Cast	wor	S S	Shep	Prests	Ded	200	DOM COM	200		Write	Down	gone	Drest.	WOO		T	Woo	Marin Marin	DOM	6
	To the state of th	64 Salsbury Road, Dover, CTL6 1EY	CISSAT	Model for The Street President CD LEB	4.8.3 Lower Powling Cottages, Powling Gradenstone, CT3.1FU	Wis Corbundice, The Screet, Buple	Land adjusted to Seguna Lodges, Gore Lane, Eastry, CT13 000	Darve Coarl Fam, Hurnell, Woodvedovsky, CTJJ 000 Beslahinsa, FM Caldell HE, Daver, CTJ 100A	THE CHAIR'S MITHER LIBBOUREN, CLIENTE OFF ROLD, REGISSORY, CTLA 899. SAY, CITY, CHAIR HIS ROLD, RegisSory, CTLA 809. SAY, CITY, CHAIR HIS ROLD, RegisSory, CTLA 809. SAN, ELF FORTER WANDER ROLD AND MISSISSEN TO SERVE WANDER ROLD AND THE STATE AND THE SERVER WANDER ROLD AND SERVER WANDER WANDER ROLD AND SERVER WANDER		1.00	Account and plant, when can are assistant we need take we reter	Worth Depot, Deal Road, Worth, CT14 0002	IA59 Box Tree Coctage, Hangman's Lane Proposed, CTL4894V	LA32 Jund at Upton House, 4 Mill Lane, Shepberds will NO 1931 Menys Meadow, Wegburn, CTS LDF	Former Numeryand Backblors Yand, The Foodsl, Preston, CT3 30 R. and Japanore to 1750 MH 1504 CT4 98	П	The Yard, 109 Station Board, Wake or, CT14 TRI.	157 & 18 Locator Road, Down, CTP RG to bronze & Tolk composition of Teleson College of Managed As (TRE RE)	SHAND STORE DOM: CTIG 15F	The state of the s	Coach House, High Steet, Weighan, CTJ 148	land to the rear of 30, Arches Court Road, WH Beld CT1634P	Size Adjoring Weighs ide House, Sandwich Yound, Whitheld, CT16 SXX	Harbert	The Odf amthous, Harmal Road, Woodnedborough CTJ3 CCQ. Size at Rox 27-9 Terretar Post, Woodnesborough CTJ3 CCQ.	Former Bakens Steam land to rate of Histolic, High Street, Earth, CTLS OFF	Artory Steel, Down, CT17 St.A.	TILDING POSSIC WARREL CLIS THE Take by the Century, Woodwigh CT13 (PA)	The Statement of Alborato Board March Mall (TI C.C.V.)	117.110, Svergate Street, Doer, CUT SOA	Barn at Balton Rimi, Wednach, Adv, CT3 3XW
E	(M to Y) noticestigate "liathoriw" a sist at \$7 \cdot \(\text{Foliy beat nebrug sist at } \)	×			2	Z Z	2	2 2	2 2 2			2 2	N N	2		M A 20 1800/51	A.	2 1	2 2	2		z	^	> 1	2 2	22	z -	2 2			2	z
E	R Accon status (Not Started, UC, CP)	5		2 2		ŝ	22	2 2	8 8	1	1	8 8	2 1	2	26	8 9	6	2 1	8 5	2	1	2 2	22	2 1	2 2	2 3	2	2 2	3 2	3 5	6	2
	2800/5	150002	SVODO	020000	15,0006.7	5,0000	5,0002	ATOMA ATOMA	15,0026 15,0020	0000		\$400Mg	20000	5,0100	5,0008	5,00001	20130	SOURS	VOIDS	SEIONI SE		0000	5,0028	01365	10000	6210/51	240062	6,00,00	16,0026	00000	16,00385	6,0003.2

March Control Contro
Change C
Manual
TOWNS VANCORDAY OR SHARING INTERPERVENT TO A SHARING A S
11.11.10.0000 R. O.

nt Planning Applications

															_
		Allocated Site Policy No		e-semigraphy	enplored	white molecules and white the second section and the second second section and second	Application area (ha)	gratinos list gradinos list erren A abgo basil	bisinass G Grant Daquesd Viscoleri - 300 Land Sand Sand Sand Sand Sand Sand Sand S	depletation unique par establicações unique se construcción (este pessor participa par establicações participas de la construcción por ol ruspa participa participa participa participa participa por ol ruspa participa participa participa participa participa por ol ruspa participa participa participa participa participa por ol ruspa participa participa participa participa por ol ruspa participa participa participa participa por la ruspa participa participa participa participa participa por ol ruspa participa particip		BEFERE WAVEL BEFERE WAVEL ELECT WAVEL BEFERE WAVEL BEF	OE/CCC Bused EL/CECC Bused TL/CECC Bused OE/CECC	201/ALCS_STRAINS (201/ALCS_STRA	ρικτιμά έσου τόμενη ρο ση
			Size at The Did Court House, Pervent Hill, Novinger, Down, CITS 411. Land deployers to Dis Wested of East Langdon, CITS 500	Nonington Cast Langdon	rectance it might exerces baddingtouse as residential institution (Jule CLBs CZ) modeling the provision of ancillary owners according less starge badding to be received inspiration with alterations to a starting according rection of a datached develing and meeting or of white date according.	0/2016 12/10/2029 FL	0.005 625	yledur		000	et et				
			SOCIABLE STREET, USE THE PER SOCIABLE STREET, SOCIABLE ST	Dover	anage of use and convenients of a singer resource of a single storey rair store is not send after a singer and a singer send of a single storey rair store is not send after a singer and a singer and a singer a single store is not the singer and send after a singer and a singer a	1/2016 04/11/2020 Ft.	0000 632	DG2 1415G Caste		2 0 2 0	3 3				
			APPOY SREEL, USAN, CTLY BA 67 and rear of 66, London Road, Down, CTLY 60P			1/2016 08/11/2019 FL	000 631	U.S. 14229 St Padgards		0 0					
A Company of the Co			Aprillord bakingat Darlongerenn, Jage Road, Weghan, CTS LUJ Roet Lon, Certerban Road, Westbern, CTS 188		This of approved the first and seek of any could be about the role of seeking. Day Only got to an end conversion to be on any could be about 1 set below to create or parking and end creation of boundary treatment, I colubring the demolston of the sharp, general, to lock to do and cultural ding the reveals description and betalls and telebrone inferred shows.	1/2016 11/11/2029 FL	8 5	4001 157186 Little 3004/No Nove 800 157379 Little 3004/No Nove		0 0	0 N				
			14 Norsan Breet, Doer, CTD 96		Convention of dwelling into two self contained illes	1/2010 11/11/2020/1	259 1100	EDD 141638 Weston, Ehrs V. d. d. Pricey	7 2	0 0 0	N				Net gain of Litherefore diduct I from total phasing figure (in 5794.9)
		1.1	91.45, Februario Poud, Douer, CTD 950. Une Old sirgearid, High Street, Wreghers, CD 350.	Down	o's stantagend		0.06 631	141330	g o	1 0 0 0	2 2 2				
Part Control Contr			Tractor Shed and Hay Barn, Upper Goldstone Farm, Upper Goldstone, Ash, CT3 2D W	(A.A.	to a dwell ingitious e	-	000 038	16038 01	0	1 1 0 0					
An ordination of a control of the	Not continue to a continue to the continue t		undat anderdrear of 204-10s, Churchtans, Deal, CTM 50s.	Deal	Denot bon of eak trig cheeling (retrospective) and erection oftweive cheeling, providen of reservoid and acces, associately parking and replacement puring to assizing those and marking the support covers and astociated as associated as from on the schemistical feet author covers and astociated as associated as	1/2016 23/11/2029 FL	0.19 6.16	921 152420 Widdle Ded & Shidden	2	0 0 11	0				Los s recorded 16/17 surveybut si te compi de s o nobineg to dedu from total phasing figured
		- 1	Hills ldb, Coll repreced Road, St. Mangeret's at CFP, CTS 6EX	Stangarets	access to stary burgation and garage to be devised that. Prior agrowal or the durings of use from agricultural building to dwell tighture and	-		14553554	2 2	0 1					
Prof. Prof	Control cont	1	Size at Summerel edd Famn, Barnod e Road, Barnode, Zapie, CB 1LD Agricultural Buildings, Sun Valley Famn, London Road, Temple far el, CTG 302	Staple Terriple Ewell	ass colated operational development. Price approval for the change of use front sea agricultural buildings into two cheeling.	9 9		144834 Ly	- 4	0 0					
		- 3	pun	rydden.	fired on of 31 two and fives storey dwellings, togother with associated access, car sarking and lands only the	13/2016 01/13/2019 61	147 629	145499 LV	0 18 9	31 31 0 0 0	8 10 10 6				
Comparison of the control of the c		- 1	Stere	Dover	Outque of use of land to fix flatte the erection of a real-bertal care from comprising 6 flats, associated parting manufacturing area. Rectition of a deal-best sand com- trocking or of appealing president of access secretarial parking, Lands caping and copin-	12/2016 02/12/2019 Ft.	0.1 616	141240	PO. 6 0	0	3				
		3	3	Capelle Ferne	piece. Ris eved matters application for the erection of a datached develog (datals pursuant.	J/2016 07/11/2019 LL	3 625	13800	0 09	0 0 0	40 S 15 20				
Activation of the control of the c		1.1	Land Adj oring Nemes C. Cacerosbown Noad, Integropowy, CT14 82F. Nams at High Fass, Old Court Hill, Novington, CT3 316		to active permission DOV/12/200723). The reground for the drange of and of two agricultural buildings into two deatings. 347, front on the 2 detailed the increase for a free section of across.	12/2016 08/12/2016 PA 12/2016 14/12/2016 PA	000 624	152838		0 0					
Part	The control of the	1	land at North Brd, Channel View Road, Dover, CT17 977)		and lander aging. Conversion of existing care horn a to provide into, Talls, erection of along story rear formation or activity to an order of the lander of an order formation or activity from the electronic meanwhald at activity and order of the lander		900	14063	0	1 1 0 0 0					
Part		1.1	Woodneys, UR Osseth Park, Deal, CTL6 99J 5 The Confers, Cross Road, Walner, G16 992	pool	ands que've; Tolygo of use to a urgle family dwelling hause (5.3) from a resident if are home. Toly cather contract rate home.	15/12/2020	900	15228	9 0	00	9 1			İ	
Particular Par		- 1	CTB705	Worth	vid scale to be reserved) ved on of a single storey building for CL use comprising four flats	12/2016 15/12/2019 OL	0.05 631		0 1 0	4 4 0 0 0	1 1				
The control of the	Particular Continue Particular Continue	1 1		Shephards well	void on of two obsulated due diffets, alterations to anking vortical areases, drives ay, increase and are parking. Through doors, "brookle ette balk onless and retrospeedive application for the		015 625	14816	2 1 2	00	~ ~				
The control of the	Exercise Control of the Control	1		Capelle Ferre	Erection of a rept at ceneral dwell regard detached parago lesizing bungstow to be derrodatend paral creation of retricular access	2/2016 22/12/2019 Ft.	000 623	DER 13944 Capel to Ferre	1 1	0 0 0	1				Net gán of O berefore diduct I from btal phasing figure (n 578.1.9
Particular Section 1997 Particular Secti			22,34 ib 34A, Mill H1, Deal, CTI 5 9KW	pool	Conversion of easiting building the front two flatt to two dwelling houses with a two storey easters bond to 24 (easity ge eleved onto to be dereddined) and end to of a first floor conservation to mosting.	2/2016 23/12/2019 FL	000 638	15145730	2 2	0	6				Net gain of O herefore distact 2 from boal phasing figure (in 570.1.5)
Particular interface Particular interface	Comparison Com	- 1	Land adjacent to all date ends, Fellins tone Road, Dovey, CT17 60U. The Hayea and Diose, Deel, CT14 500.	Dover	9		0.96 631	152078 W	1 20	1 1 0 0 0	29 10 19				
			20 The Marins, Deal, CTM 6WG	ped		- 5	20013 637	153488 W	1 3	0 0 0 1 2	1				Net loss of 2 threefore deduct 3 from teal phasing figure (in 5794.5)
Proceedings	Comparison Com	- 1	Kensore Court Farm, Lenacre Lane, Whild d.C. C16 3H.	Dower	funds on or are, were established ower reply, oness on or access and partially (sessing team) to be demost heaty.	12/00/2000 FL	000 635	9020 145702 Whaffeld	0 7 9	2 2 0 0 0	*				Net tain of 2 Perefore debut 1
			180 London Nood, Deal, CT14 997	peq	-		015 698	15208 W	10, 31	2 0 8 0 1					from bbalphasing figure (in Smt.s)
Particular Par		- 1	Southern Water Pumpi ngStall on, St Richards Road, Drail Ne at Prepara, London Road, Shodhon, CTB OAD	Deal	creat order to begin angue, a beginning but bring programme a service order to the angue of white and across and an ordered parting. Control order a dead medical and an order of the angue of the angu	17/2017 17/01/2020 Ft.	033 636	150877 W	0 14 0	10 0 0	10 11 11 11				
		ıl	Description and Farm, Description, Prestor, CT3.1HW	Preston	Price approval for the change of use from agriculturabuildings to three residential the dings	17/01/2020	100	349 15990 Little Rour/Mchone	2	0 0 0					
	Control Cont	11	ARTER ORDER THE FINAL SERVICION FROM, DESTROAM, SARINS, N. D. LEG. [461 STATE STREET, DON'T CTLY TOO, Kinn Africa for the Contraction of Management of The BANT	Down	Another experience are encounted for the more resolution of the control of the co	20/01/2020	0000	2533 1411-6 Town & Per 710 1465-9 Down of Per	,						
Section Control Cont	Section Control Cont	1	Did House 25.5t Mingaets Book 5t Margaret 5Bay, CT15 600	St Margaret's	freeds on of two deletahed due dings and creation of access (estating duesting to be den obland)	1/201/ 30/01/2020/1	040 636		1 1	2 0 0	"				
The Interconcentration The Interconcentrat	The Interconcent Content of the Content Content Content of the Content		Southgale, 17 Genridle Road, & Nargaret's Bay, CTI5 (G)R	St.Margaret's	freeton of a databled dwelling (astring to be dereighed)	-	012 630	144571.5	1 1	0 0 0					Net gain of Derrefore debact I from phasing figure (In SYHLS)
	THE STATE OF THE S	- 1	Theber Bars, Crodshand farm, Crockhard HB, Winghans, CT3 JW	Mrgham		_	000 624	155996	-	0	-	-		1	Sea spin of I freedom debact
Particul 11, No. 1018 Section 12, No. 101	Figure 11 to compare the control of	- 1	180 Chresdon Street, Dover, CT17 998	Down		7/20/20/20 LT	0.012 630	14110	1 2	0 0	*		1	1	from phasing figure (in STHLS)
	A MATERIAL M	- 11	Land east of 18.2, Woodvas borough Lane, Easty, CTL3 GDX Size south of, Marthorough Road, Dask, CTL4 Std.	Eastry	- 11	0/2017 06/02/2000 Ft.	0.4 636	15531	9 0	0 0 0	9 6 6				
Ash Developes 0.19 0.1300 1.500/2000 0.19 0.1300 1.500/2000 0.19 0.1300 1.500/2000	In president alterated ACT (1989) The Commission of the Commission	ı I	10, 28 and 10, Taher Street, Sandwich, CTLS 90.	grapus		20/2017 09/02/2020/1	200 635	158008	0 0	0 0 0					
AAR Transmertipledade, Commerciple are Road, 2. Marzane's at CFBs, CTB (8) St Marzane's at CFBs, CTB (8) St Marzane's at CFBs, CTB (8) St Marzane's at CFBs, CTB (8)	uso foresterord General Branch State Company (2007)	1 3	January Augment Lo, 49 New Meet, AN, CS 284 Townsord Paddook, Townsord Farr Road, 9, Marca	C mangacot s	the ships forci on of an detached du ships, great on of whiceler agos sand associated car- sorrives.	02/2011 13/02/2020 Ft	0.5 689	TOTAL LIBERTO ALTO SOUTHWINE THE PARTY OF TH		5 0		E			

190.007

1080000		Т	т	Г			_	т	г	т	т	г	Т			т		Т			т
							Net gan of Literefore diduct L from boat phasing figure (in 1998 S.										re daduct 2 ure (in			Reserved neaters application has been applied for but is not yet determined (17/00054). The applicant is D.O. who interest to	1000
							Net gan of 1 freedone didux from total phasing figure (in 1704 fi										Net gan of 2 ferrefore datact from total phasing figure (in SYM, 9			leserval natters application in potential (17/0006). The spekers is 0.00 who intends	
							Vet gain o York beal										Vet gain o hore bead VMLS	l		beserved beterrine topicari	
QEDC benefig for stim to oil besefig for stim to oil		Ŧ	F	H				F	F	F	F	F	F			ŀ		F			1
8E/2ECE Busing		Ŧ	F	F		_		F		-			F			F			_		Ī
26/2002 Busines		Ŧ	F	F				F							Н	F					1
SE/MOS Burney		Į	L	L				L								I					
EE/CECC Mannage		İ	İ	L				İ								İ		L			Ì
15/pccc griss/12 52/tccc griss/12	-	ł	ł	H				ł	-	-	H	-	H		-	ł		ŀ			
ce/sccc Bunnya ex/teror Bunnya		Į	L	L				L								I					
#E/ECOS BANNAY		İ	İ	İ				İ								İ		L			İ
as/stos galando		t	H	H				H	-	H	H	-	H			t		H			7 77
92/9202 Basseld 92/9202 Basseld		Ŧ	F	F				F	F			F	F			ļ					1
EZ/ZZOZ Bannya	2		İ	İ				İ								İ					
12/0202 Bases44	9		ŀ		ä			ŀ								t		ŀ		9	
e1/atoc grisself oc/etoc grisself	9		1	H	10 10	~		1	3	,	-	3	6		5	1	•	3			I
BT/2102 Busings		ļ		0	9	~			-		-	-	o.	1	9	ļ	-			,	t
Total extent units (is No of units remaining on application which are either for started or under (if minut course of committee)	2	١	ĺ	l				l		ľ					-	l		ĺ		·	44
No of units lost during the survey (Le. units demolished or change of use underway)	Ľ	ľ	ľ	٥	Ľ°	٥	Ľ	ľ	٥	ľ	ľ	٥	٥	_ °	Ľ	۴	ľ	ľ	٥		
No of units under construction Units completed during the survey year		9	0	1	0	0		0	0	0	0	0	0	0	0	0	0	0	0		
batrata fon alinu to oli	143		t	٥	2	~	Ŀ	t	n	Ŀ	Ŀ	n	٥	-	91	t	-	r	_	3	44
summer of units on application (te Column 9 minus Column C)	283	1	_	-	2	~			~		-	~	6	1	01	Ī	2	7	-	3	
No of units lost on application through demolition or change of use (gross)		١	ľ	1			L	ľ		L	Ĺ		3	-		-	Ĺ	ľ			
binimens - 5 to beat bagolwed ytuoiver9 - Jd9	143		Ļ	104	- 2	PQ.		ľ	-		Ė	ø	'Do	, a	1 1	ľ	70,	Ĺ	-		1
ernen (eboo breite		Τ	por		Ĭ			Ī		Γ		rion				ľ		Ĭ		,	1
	152028 Middle Deal & Out dec	2	nepuisadin	st Myrgaret's at Ciffe		Whore	1C323 Middle Dad II Codden	Utfe Sou/M/More	Whitne	to harve	1462(D St Margaet's at Office	14158 Makon Dritt Validition		154597 jt tt e 80ur/Ns have	14638 St Mersant's at Offe	Utte Sour/Ashone					١
	Me Ded	throat.	home/5h	Wrgaret	6 (4)	1571SELLITE Scur/Ne None	After David	le Sour/	15565ELtde Sour/Milhbro	156780 Life Brackle bare	Vargaes	aton the	own & Pier	le Sour/V	Versami	V/rog et	8	month	Vibra		and Market
guidher \$2	2008	148335	A) Gree	1660M St P	156236 Sandwich	7158 Ute	24.20	159987	2002	90300	6230 54.9	1566 Ma	141138 Tou	10.567	6388 519	110 2566	1415% Caste	155346 San	151346 Eas		
gedina 92			192500		68817 15	969 15							632054 14			570					1
Vobiceoou was (pr)	4.7 617000		12 636	058889 901	400 683	0.00 624060	000 610016		000 627887	0000 639650	000	0.02 633091		11.9579	O33 GRAIS	2000 623GTC 1559AF	000 63327	100 633541	0.13 634684		
	Ľ	000	ľ	0	-	ó		0.015	å		L	å	000	ō	0		Ö	000			4
(In Ore 190 of a Or and a code	ă	1	1500	14 000	- ŭ	30 17	- a	W OD.	Vd OZ	100	10/08/2000 PA	19 02	1500.	2	200.61	WOX	ű A	1/00	8	j	1
	27,802,2000	27.602.70	02/03/20	007/50/10	03/03/2000	03/03/2000	OC. 111.710.20	0605/2020	06/03/2020	IONUSONEI	10,03/20	10/03/2020	17/03/2000	13/03/2000 FL	24/03/20	24,03/2000	24/03/2000 Ft.	28/03/202	29/03/2020/04	9	
etab noisibed	78.002.20017	1101	100	Ŀ.	04/03/2017	0,00,2017	0.003,70017		05,007,2017			1000/2011	1703/2017	7105/50/22	36/03/2017 26/03/2020 FL	36,05,2017	34,03/2017	b	2003/2017	Note that the state of the stat	
pusknun		75,000	0,00	01/03/201		00/00	90	۰	00/00	-	2002	20/00	0/0	10/22	30,00	30,00	98	25/03/20			1
	Outbre application for a mixed use development incorporating M2 real dental units, Richappe III of M2 is 3 Topics of M3, 350 byte of OI), and a link road between A bert Road card and Doubl Grone matters research.	l	l	l	enverd neutors application pursuant to cutine application 15,00780 for the details of in appearance, landscaping, layout and scale of 22 dardings with public open space, addoors and car park for allage hall	ogsted	e rear	rior agrovation the during of use from a prioritization libriding to a dwell refrome	Sertial	red on of two olest-dreid dwid lings with as sociated parking and parking for tho. 43 these resis	808	J		e resident ocess on	pue Bur	L	~	ļ	udine application (direaties reserved) for the erection of one detailed and one pail is set-detached deallers, creation of associated vehiclar access and carline.	And the private plant specified and the three processing of the private plant specified and processing of the private plant specified and processing of the private plant specified and processing of the private plant specified and processing of the private plant specified and processing of the private plant specified and community contains a broad specified and processing of the private plant specified and community contains and processing of the private plant specified and private plant specified and private specified and private plant specified and privat	I
	Z residani stareen Al				ORD for th	ion of ass	stwo stor	to a dwell	twores	AL BURGER	A Republic	robedfla		on a singl discalar ark elevati	ued'ssa	n gang a	io 22 and	Indpant	etadreda	olty haby 1); rotal eted lish rate new socies aping, wi	l
	watng M		1500001		Jon 15,00	sdforeat	o uopo	publish	adregina	d pue llu	rioutoret	stand to		nersionii 1 of rieus Ioor to fro	Nedarae	mtosing	etes in N	Stace St	of one d	e (Class D rec suppo o broorpo outsion of indilands	l
	rk i noorp I, and a la		f vehicula	3u gan	e application	eding a	eling, en	priodice	utura tx	atedbase	Beurgo	rasefico edeleter	ahredflat	ili Bate cor id oreation lation of c	gouog no	uturatba	Grasor	creation	e eredio	are carb are carb aduding 6 campus on and p	l
	Lither application for a mixed-us e development i mosponating list real derital units. Josep 81 Office, 370 apr of Al, 280 apr of DI, and a link road between Albert Roa Viscatheal Board (once matters creament).		edion of a detached dueling and creation of whicular	hange of use from holiday lid to no idential dwelling.	red scale	nvention of outbuilding to he oresidential dwellings and foreation of associated sking spaces	wiston of building into two self contained duellings, erection of altwo storey rear Parties a creation of selected as processors and three man.	YOURSON SE	and rise approval for the change of use of an apricultural buildings no two residential and less.	eth a sod	tor approval application for the change of use of an agricultural building trice a ad finghouse	uange of use and conversion of first hoor into a self-contained far obed fi observers UPV Cuindows/door and as objected external abrastions	hange of use and convention to nine self-contained flats	ired on it a single sorcey near estate ion to facilitate convension into, a single reads the Maria control of databased gamps/sorce and oreation of man virtualization and manufaction of manufaction of manufaction of door to front elevation arrenal description).	wed on of 30 dwellings (2 with car barrs) oreation of white dar access, parking and as contact landscaping.	or or aggrovatifor the diange of use from agricultural barn to single dwelling	Dange of use and conventionings & dealings (2 maj sonettes in No. 22 and 2 associates in No. 24	red on of a 2no semi-deteched deelhas and creation of access and partition	Assessment of the action (after attest reserved for the erection of one detailed and or if seri-detailed dealers, creation of associated vehicular access and partition.	Abbes par repaga attach the acceptation of a new core wait higher over over the contract of higher the core of the core over the core of the core of the core over the core of the core over the core of the core over the core ov	
	Uthre application for a mised us elevatory Days 81 Office, 370 apr of A1, 280 apr of C of Southwell Posel Gome realthy conventil	ŀ	'he and c	dato res	renved natters application pursuant he appearance, landscaping, layout a addocks and car park for village half	broresh o	sel corts	e of use f.	naso yo aa	e dings e	ar frecha	/dor an		earestore edgarage olshady, i	aft arb	e of use f.	mirtos	had ded	cestesen	udhe pi arringspil askon for the constrone. 145), and 100 ns. 5 bed residental us. 145), provision of learning and committee for privary school including early years privary school including early years privary school including early years privagenees, all a good acid carpathing.	
	370sgra c	and shared	Pard dured	Appropria	reducation reducation was for all	d gribbus	into two	the drang.	grand art	вфедфя	deaton fo	verdoes.		of deads of deads of deads of deads long	atheps(2 s.	the drang.	corwesk 24	errit chettic	V(directs) bedings	BRThab, 0.2-5 bec 10 learn induding x soot acc	1
	ti Office,	44.44	Yadead	f use fron	watters a, warroo, las and car p	and outb	f budding	walfort	rovatfort	of two det	pde proc	Free and		red) on of a single store in direction of objective to be single stored on of objective to be	redion of 30 dedings is obited landszoine	ovalfort.	ange of use and con- alconetties in No. 24	Yearns	ppil cation stached of	proprietal prodution provision ny school ens., all a	
	B reprose	Trent man	Credions	O adunto	Renvedi the appear	Convention of o parking spaces	Owition	Prior aggre	oute appropriate	purper o	Prior approval	Charge o	Charge o	fredion. dwdlrg, (esisting) amended	Erection:	WOOD BODY	Change or	credions	Sudine a	Centre, or A148); a (Class C3) 2fe prima prinargens	
insmittis	Г	Ĺ	Spirit well	astradou c		Γ		ſ	Γ	Г		Γ	ſ		uq.	ſ		ſ	ired Morgehan		Ì
	Fed	O resolves	Shepher	east an	worth	Wreham	prog.	agges	State	5	East Langdon	Down	DOME	googseçous	uopaur 1 avrij	wegon	DOMY	Worth	Great Mo		-
statibbe latical		ĺ	ľ	ĺ		Ì		ľ			ĺ		ĺ			ľ		ĺ	Ì	'r Road	I
		ĺ	l	ĺ				l					١			Ì		l		Anderdelichen Gereien. I and to east of sandwith Took and north west of Reponsore Took)	I
		ĺ	l	l				CTS 1D4	L	T8.2584	١		١			Ì		l	300	nwest of	I
		ļ	¥	475.1				sol Staple,	CTSEG	at Ath C	CT15 SA			73.194		ĺ		10	am, CTte	andnott	l
	880	CTATE	4 CTB?	don chi		mre.		Ower Roc	Ye Such	New Stre	uopāun.		110	s proc. C	500	318X		A CTMO.	(Mongeh	to Pood	I
	ord northe West side of Albert Board Deal CTA 689	of adjusted to Workston. The like Bonschan CTA IDH	kew Road, Shephards well, CTE 7P1	d Stabbles, East Side Farm, The Street, Bust Langdon, CTLS Si	8	ambridge Out Farm, Raple Road, Wingham, CT3.IIIJ		Potting Shed, Laybam Garden Centre & Pursery, Lower Road Staple, CT3 LUF	mat Surmerfield Farr. Birns de Poad Birmot e Stade. CT3.LD	nditothe rear of 39 & 41 industries areas and lines forces. Ash CTS 259-	if House, Solton Mitmor Farm, Solton Lane, East Langdon, CT15 548		robealt ouse, Waterbo Crescere, Dover, CTL799W	8.2 North Corner Cottages, Saddlers HB, Goodnas tone, CTS 119	and at West Sale, Wastade East Landon CTS Sale	mat Deerson Fairs, Deerson Lane; Presson, CTS 163		and adjusted to Manifelinds, Jublice Board Worth, CTJA 00.1	and adjacent to Also Cattago, Chern Lane, Geat Mongehary, CT14 CH	d'Sande	I
	1 Boad C	of filter to	Soud, She	ie Street,	40,014	Y Dad	7000	Certre &	Tris cele Ro	or action	, Solton	9	ect, Dow	addes	and Lane	ntane, P	W1191	300 kee fi	Orem	a a p	١
	to of Albert	frank D	Out View	t Farre, Th	treet, Wc	r, Raphel	Orderd Javana Deal CTM 9800	a Garden	Farr. Da	0.8.41 ive	and Farr	r.CT161		S Sadingo	Astride 6	e, Deerso	T) Jones, CT	ohlands	e Catage	rejon (a	
	Week de	re to We	ottage, Mesdoul	525,530	ry, The S	OutFar	de se e	d, Layen	reerfield	toat of 10	Solton M	act. Dove		Corner C	or Side. W	rsonfan	Street, C	r£ to Mai	rktoAlo	rban Elde	1210
	ytoothe	vitadane	ne Cottag	d Subbles,	enungia.	rebridge	Owtract	eting Shis	mat Sum	wfrothe	FHOUSE	Bissin Street, Dover, CT16 180		22 North	nd at Wes	matbee	224 Castle Street, Daver, CT16 1PW	nd adam.	ogeope pt.	what led urban	
Allocated Site Policy No	- 3	ľ	á	8	WOYOU BIS INVINUENCY, The Street, Worth, CT14 000	e O		8	100	- 3	ð	96	W	2	JET PEVI	2	8	Š	LAS? Lar		
je gjeje Sangeor javog kl _e ug ur cute s - Annocesty, subbjeregoor (g. ce. yg)	2	,	٨	k	22	2		z	2	2	z	2	z	ž	9	z	z	ŀ	2		
Appen status (Not Started, UC, CP)	ž	2 24	V 24	A A	2	2	Ì	V 94	2	12	2	2	7 SA	8	92	2 × 54	2	7 24	2		
more or or or or or or or or or or or or or	00130	CALUAN	\$210	90770%	19110/9	6,01463	corres	6000	MCOOV2	conse	6,01427	2000/	90710/9	1,000,4	990039		70007	61110	1,00063		
	951	į	164	163	391	165	1 3	177	120	1 3	1 391	120	161	9/25	16%	181	021	101	1 2/2	1 - 5	1

1987077

Notes on permissions that involve losses of dwellings

The spreadsheet shows that the planning permissions include the loss of 62 dwellings in total. The phasing of each permission is, however, based on the gross number of dwellings permitted. Losses are accounted for in the following way:

- Those permissions that have been implemented in the monitoring year record losses and gains and the net outcome is used in the overall total of completions (8 dwellings involve 8 applications (11/00127, 12/00329, 14/00190, 14/00432, 14/00913, 15/00164, 15/00502, 15/01167).
- Permissions which involve a net loss of dwellings but have yet to be implemented are phased as a negative number (3 permissions involving a net loss of 5 dwellings - 14/00182, 14/00157 & 16/00743)
- The remaining permissions which involve a net gain but have yet to be implemented are phased using the gross number of dwellings permitted in order that this will tally with on-the-ground completions. This involves 49 dwellings of which 45 have been phased within the 5 year period and 4 dwellings phased beyond that. In order to account for phased losses 45 dwellings are deducted from the gross 5 year supply of 2,136 to give a net total of 2,091. It is this figure that is used in the 5 year land supply calculation.

Appendix 5 Infrastructure Delivery Table

Table 5.1

Type	Infrastructure Required	Broad Timing	Comment
	Terminal 2 - Dover Western Docks Ferry Terminal (Port of Dover Masterplan)	2006-2011 2011-2016 2016-2021 2021-2026	A Harbour Revision Order was granted for Terminal 2 in November 2011 and work on the construction of the signalisation of junctions has been completed.
(cont)	Package of sustainable transport measures for Dover (identified in Dover Transport Strategy)	2006-2011 2011-2016 2016-2021 2021-2026	Dover District Council, working in partnership with KCC Highways and Highways England have commissioned WSP/Parsons Brinckerhoff to update the 2007 Dover
			Dover Transportation Study. Part of this commission involves reviewing and updating the Dover Transportation Strategy and using the updated Model to test a number of interventions that have been
	Dover town centre to	2006-2011	suggested by a range of partners. Agreement has
	Whitfield express bus link (Dover Transport Strategy)	2011-2016 2016-2021	now been reached with the owners of WCBP for the

Infrastructure Type	Infrastructure Required	Broad Timing	Comment
		2021-2026	ability to call on a BRT route through the WCBP. A Marginal Growth bid has been submitted to the HCA for the BRT bridge across the A2 and a link through the WCBP
Transport (cont)	Identification of access arrangements into Whitfield from A2 and A256	2006-2011 2011-2016 2016-2021 2021-2026	Outline planning permission has been granted for Phase 1 (1,400 dwellings) and a reserved matters application has been granted for 90 units. Construction of a roundabout on the A256 is complete.
Affordable Housing	Provision of forms of non-market housing - the Regional Spatial Strategy seeks 30% of total housing completions to be affordable. This equates to at least 3,030 affordable homes by 2026 and 4,200 in relation to the Strategy's total provision of 14,000 homes. (see also the Strategic Housing Market Assessment)	2006-2011 2011-2016 2016-2021 2021-2026	During the monitoring period of 2015/16, 185 affordable housing units were completed. These units were completed throughout the District.
Education	New secondary school facilities in Dover and Deal	2006-2011 2011-2016 2016-2021	Construction of new facilities at the Dover Christchurch Academy has been completed.

Infrastructure Type	Infrastructure Required	Broad Timing	Comment
		2021-2026	Permission for a new teaching block and sports hall at Castle Community College in Deal was granted in January 2016.
	Primary School provision	2006-2011 2011-2016 2016-2021 2021-2026	Phases 1 and 1a at Whitfield include 2 2FE primary schools.
Health	Replacement facility for Buckland Hospital, Dover (PCT/Hospital Trust programme)	2006-2011 2011-2016 2016-2021 2021-2026	The new Community Hospital in Coombe Valley opened in June 2016.
	Two/ three new general practitioner based facilities in Dover (PCT advice 2008).	2006-2011 2011-2016 2016-2021 2021-2026	There has been a resolution to grant planning permission for a new Health Care facility in the Village Centre as part of the Whitfield urban expansion.
Social Infrastructure	Replacement indoor sport and recreation facility, Dover	2006-2011 2011-2016 2016-2021 2021-2026	Indoor Sports Facility Strategy was adopted in July 2016. Construction is currently underway at Whitfield for a new District Leisure Centre.

Infrastructure Type	Infrastructure Required	Broad Timing	Comment
lype	Indoor sports facility at Aylesham (District Sport and Recreation Strategy 2008)	2006-2011 2011-2016 2016-2021 2021-2026	Phase 1 of the Aylesham Welfare Leisure Centre opened in October 2011. Phase II, the indoor sports facility, will be funded via development contributions once a significant of number of dwellings are occupied in the
Green Infrastructure	Wetland nature reserve - Worth Minnis (Regional Spatial Strategy Policy EKA7)	2006-2011 2011-2016 2016-2021 2021-2026	Aylesham expansion area. Planning permission (DOV/09/00780) was granted on 10/2014 for change of use from agriculture to nature reserve for 94.7Ha at Willow Farm, Worth; Planning permisson granted (DOV/09/00780) for change of use from agriculture to nature reserve for 113.4 Ha at Minnis Farm, Worth. Work is currently ongoing on these projects.
	Improve condition of AONB, especially chalk grassland (Kent Wildlife Habitat Survey 2003 and	2006-2011 2011-2016	Up on the Downs has created, restored and improved 175ha of

Infrastructure Type	Infrastructure Required	Broad Timing	Comment
	Kent Downs AONB Management Plan)	2016-2021 2021-2026	chalk grassland habitat for the benefit of wildlife and people within and adjacent to the AONB, including the creation of two new nature reserves. Kearnsey Parks HLF project is underway, which includes plans to restore about 0.5ha of chalk grassland.
	Improve condition of Kingsdown to Walmer Local Wildlife Site (Kent Area Agreement 2008)	2006-2011 2011-2016 2016-2021 2021-2026	Management plan developed, but lacks local support. Local progress being undertaken in discharge of a unilateral undertaking linked to planning permission DOV/12/00770.
	Develop Green Infrastructure Framework	2006-2011 2011-2016 2016-2021 2021-2026	The Green Infrastructure Strategy is being updated as part of the Local Plan Review.
Utility Services	Water supply (Water Cycle Study 2008)	2006-2011 2011-2016 2016-2021	Work is ongoing with Affinity Water to determine how Whitfield Urban

Infrastructure Type	Infrastructure Required	Broad Timing	Comment
		2021-2026	Extension (WUE) will be supplied with water.
	Waste water system (Water Cycle Study 2008)	2006-2011 2011-2016 2016-2021 2021-2026	The issue of waste water services for the WUE is subject to public enquiry.
	Gas mains	2006-2011 2011-2016 2016-2021 2021-2026	The planning applications for Phase 1 and 1a at Whitfield include gas main reinforcement works to ensure supplies to 2,600 dwellings
	Electricity supply (EDF Energy Assessment	2006-2011	The planning applications for
	2008)	2011-2016	Phase 1 and 1a at Whitfield include
		2016-2021	works to an existing substation
		2021-2026	which would support some 3,000 dwellings
Flood Defences	New flood defence system required from	2006-2011	Sandwich flood defences were
Deletions	Sandwich to Pegwell Bay	2011-2016	completed during
		2016-2021	the summer of 2015. In March
		2021-2026	and April 2016 the Kingsdown sea defence scheme was implemented.